

TANEY COUNTY PLANNING COMMISSION

P. O. Box 383 • Forsyth, Missouri 65653 Phone: 417 546-7225 / 7226 • Fax: 417 546-6861 website: www.taneycounty.org

AGENDA TANEY COUNTY PLANNING COMMISSION REGULAR MEETING MONDAY, JULY 15, 2013, 6:00 P.M. COUNTY COMMISSION HEARING ROOM TANEY COUNTY COURTHOUSE

Call to Order:

Establishment of Quorum Explanation of Meeting Procedures Presentation of Exhibits

Review and Action: Minutes, May 2013

Final Votes:

Gee Jay Ranch Arena/Campground Verizon Wireless In His Precious Sight Daycare

Concepts:

Taney County Fire Protection District #9 Addition Jack and Sally's Gunworks Country Plaza Business Park

Old and New Business: Tentative



TANEY COUNTY PLANNING COMMISSION

P. O. Box 383 • Forsyth, Missouri 65653 Phone: 417 546-7225 / 7226 • Fax: 417 546-6861 website: www.taneycounty.org

MINUTES TANEY COUNTY PLANNING COMMISSION PUBLIC HEARING MONDAY, JUNE 10, 2013, 6:00 P.M. COUNTY COMMISSION HEARING ROOM TANEY COUNTY COURTHOUSE

Call to Order:

Chairman Rick Treese called the meeting to order at 6:00 p.m. A quorum was established with eight members present. They were: Rick Treese, Ronnie Melton, Steve Adams, Dave Stewart, Mike Scofield, Randy Haes, Ray Edwards, and Rick Caudill. Staff present: Bob Atchley, and Bonita Kissee.

Mr. Atchley read a statement outlining the procedures for the meeting and presented the exhibits.

Public Hearing:

Veterans Victory Village: A request by Marie Fulkerson to allow Nick and Jo Byma to develop a 245 unit residential housing complex held in a condominium style of ownership providing housing for disabled veterans and their families via a total of seven monolithic dome structures. A number of multi-purpose domes will also be constructed providing year-round activities and services primarily for the disabled veterans and their families. The project is located at 2657 Sunset Inn Road. Mr. Atchley read the staff report and presented pictures and a video of the site. Mr. Treese clarified that this property is at the end of Sunset Inn Road. The applicant made a statement addressing the cost of the project stating that it is not a 70 million dollar project and that they have no idea what the cost will be. They are aware of the enormity of the project and that according to maximum density they could easily have 2000 families, guite a bit different from 250 that they are requesting in her opinion. She stated that the important issue is why this is being done, and that a project of this type is very necessary, because the occupants will have fought and died for our freedom. Mr. Treese asked if the recreational area is for the public or just for the occupants. Mrs. Byma stated that it is for the residents, but that they can have guests. Mr. Caudill asked if the condos will be for sale or if they are only for veterans. She stated that they are focusing on veterans and veterans families at this time. Mr. Treese asked if what was presented is a complete site plan. She stated that it is as best as they can make it for now.

At this time the public was allowed to speak. Mr. Bob Schanz was the first to speak. He stated that he is favor of veterans, and stated that his parents were in WWII, and he has donated money to them. However, he feels this is not the right place for this type of project. He feels it should be closer to hospitals and other necessary things. He wanted to know who is putting up the money, and feels that it is being planned to make money on. He had a concern about the size of the road and that school busses would not be able to pass or turn around. He felt it would not be safe for children or people walking along the road, with cars passing. He asked the Commissioners to drive down the road and see for themselves. He did not feel land should be taken from the property owners there to widen the road for this project. Mr. Treese asked Mr. Haes what the width of the road right of way is. Mr. Haes said it is 40' and that additional property would be needed.

Will Gay who lives in the neighborhood, had concerns regarding the size of the road and stated that school buses could not drive down there because of the size.

Darrell Moore who also lives in the neighborhood stated that his dad owned property there before his death, and he and his siblings inherited the property. He was concerned that they would be forced to give up property for widening the road. Mr. Melton asked if there would be land taken away for road right of way. The applicant stated that of course the road issue would have to be dealt with. Mr. Treese stated that the road issue would have to be addressed. Mr. Moore stated that years ago his father was turned down by the Planning Commission for a business.

Mr. Caudill asked if the applicant had discussed the road issues with any of the property owners. Mrs. Byma stated that she has talked to Mr. Haes, but not the property owners until the County decides how wide the road right of way needs to be. Mr. Haes stated the road would have to fall under county road standards, which calls for a 50' right of way. Some would have to be surveyed.

There being no other questions, the public hearing was closed. This request will be voted on next Monday.

Old and New Business: No discussion.

Adjournment:

With no other business on the agenda for June 10, 2013 the meeting adjourned at 6:46 p.m.



TANEY COUNTY PLANNING COMMISSION

P. O. Box 383 • Forsyth, Missouri 65653 Phone: 417 546-7225 / 7226 • Fax: 417 546-6861 website: www.taneycounty.org

MINUTES TANEY COUNTY PLANNING COMMISSION REGULAR MEETING MONDAY, JUNE 17, 2013, 6:00 P.M. COUNTY COMMISSION HEARING ROOM TANEY COUNTY COURTHOUSE

Call to Order:

Chairman Rick Treese called the meeting to order at 6:00 p.m. A quorum was established with eight members present. They were: Rick Treese, Randy Haes, Dave Stewart, Mike Scofield, Steve Adams, Ronnie Melton, Ray Edwards, and Rick Caudill. Staff present; Bob Atchley and Bonita Kissee.

Mr. Atchley read a statement outlining the procedures for the meeting and presented the exhibits.

Review and Action:

Minutes; May 2013, with no additions or corrections a motion was made by Ronnie Melton to approve the minutes as written. Seconded by Steve Adams. The vote to approve the minutes was unanimous.

Final Votes:

Veterans Victory Village: a request by Marie Fulkerson to allow Nick Byma to purchase and subsequently construct condominium structures on 139.4 acres located off Sunset Inn Road. Mr. Atchley read the proposed decision of record. The Byma's were represented by Scott Beanland. Mr. Melton clarified that item #7 of the proposed decision of record would need to be complied with before a Division II and landgrading permits were issued. Mr. Stewart stated that he didn't think the Planning Commission had the authority to request the developer to acquire additional right of way on a county road. Discussion followed with Mr. Edwards stating that in his opinion the taxpayers should not have to pay for widening a road for a development. Mr. Caudill agreed with Mr. Stewart that the developer should not have to acquire additional right of way on a county road. Mr. Stewart stated that if the developer could not get all property owners to agree to give up the land to widen the road the project would not move forward. Mr. Treese stated that he thought it would be impossible for the developer to acquire all the land needed. Roads are built as the need arises in Mr. Stewart's opinion. Mr. Atchley asked if there would be a consensus from the Planning Commission regarding the stipulation on item #7. Mr. Haes stated that the burden

should be carried by the developer, because he is creating the added traffic. Mr. Beanland, representing the developer stated that they are willing to share in the burden of the added traffic on the road. Mr. Haes stated that studies should be done by the county showing what improvements would need to be done to the road. Mr. Beanland questioned compliance with the new county road standards, as opposed to the standards when the road was first built. Discussion followed regarding if improvements can be made to widen the existing road as it is without obtaining additional property. Rick Caudill made a motion to delete the added language to #7, seconded by Dave Stewart. Discussion followed. The vote to exclude the proposed addition was four in favor and three against. The vote to remove the addition carried. Rick Caudill also made a motion to approve the project based upon the decision of record, with three in favor and three against. Discussion followed with another vote held with four in favor and three against. The project was approved.

Concepts:

Gee Jay Ranch Arena/Campground: a request by George Cramer to operate an equine oriented campground, and arena with restrooms located at 160-220 Frank Rea Road. Mr. Cramer explained his plans to the Planning Commission. This project will proceed to public hearing next month.

Verizon Wireless: a request by Rodney Sullins to allow Verizon to place a wireless telecommunications facility consisting of a 300' self support owner, and equipment shelter within a 6' chain link fence located at 3271 Ridgedale Road. The representative Frank Manzina explained the plans and location of the project, and explained how the tower is designed if it fell. A letter will be provided for the file addressing this. This project will proceed to public hearing next month.

In His Precious Sight Daycare: a request by Rick Anderson to allow Patricia Mondt to operate a day care facility on property located at 291 Curtis Drive. Ms. Mondt explained her plans. The driveway was discussed. This project will proceed to public hearing next month.

Old and New Business:

Mr. Atchley discussed having name plates for each member so the public and press can distinguish who makes motions. The Commission directed Mr. Atchley to do as he saw fit.

Adjournment:

With no other business on the agenda for June 17, 2013 the meeting adjourned at 7:00 p.m.

13-13A

APPLICATION FOR CONCEPT DIVISION III TANEY COUNTY PLANNING COMMISSION

The Concept Application is for the use of the Planning Staff and Commission to enable us to know the nature of the planned project. The official Division III Application for permit will be filed along with everything needed to complete your file, as listed on the Division III Procedure Checklist. Division III Applications: \$150.00, Special Use Applications: \$150.00.

NAME OF PROJECT: STATION 9 ADDITION
NAME OF APPLICANT: WESTERN TANEY CO. FPD (Must be owner of record)
SIGNATURE: DATE: 6/25/13
MAILING ADDRESS: 221 JEFFERSON RD, BRANSON, MO 65616
TELEPHONE NUMBER: 417-334-344-0
Representative Information
NAME OF REPRESENTATIVE: JAMES K SINGLE
MAILING ADDRESS (rep.): SAME
TELEPHONE NUMBER (rep.): SAME

Revised 01/01/2010

Property Information

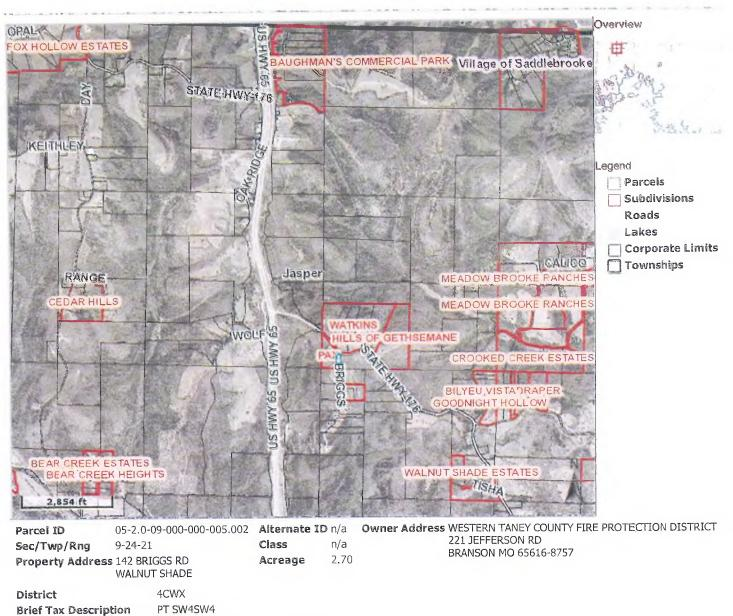
ACCESS TO PROPERTY (street # and name):	
14.2 BR1995 RD	
Number of Acres (or sq. ft. of lot size):	
PARCEL #: 05-20-09-000-000-005.002 (This number is on the top left hand corner of your property tax statement	nt)
SECTION: 09 TOWNSHIP: 24 RANGE: 21	
NAME OF SUBDIVISION (if applicable):	
Lot # (if applicable)BLOCK #	
WITHIN 600' FROM THIS PROPERTY IS: (Check all land uses that apply)	
□ Commercial □ Multi-Family ⊠ Residential □ Agricultura □ Multi-Use □ Municipality	al
SEWAGE DISPOSAL SYSTEM: Treatment Plant Individual Central Sewer: District #	
WATER SUPPLY SYSTEM: Community Well Private Well Central: District #	
DOES THE PROPERTY LIE IN THE 100-YEAR FLOOD PLAIN?	💐 No
THIS REQUEST FALLS INTO ONE OR MORE OF THE FOLLOWING CATEGORIES:	G
 Residential Special Use Multi-Family Commercial Industrial Other – Explain: 	
Deviced 12/10/02	

Describe in detail the reason for your request:

RUILD A DUPLEY ATTACHED TO THE FIRE STATION TO ATTRACT TWO FIREFIGHTON FAMILION TO AN AREA THAT HAS ONLY ONE VOLUNTER, THE LIVING QUARTERS ATTACHED TO THE STATION WOULD HELP LOWER THE INSURANCE RATING FOR THE COMPANY.



Data Created: 5/24/2013



(Note: Not to be used on legal documents)

Last Data Upload: 5/24/2013 4:02:47 AM

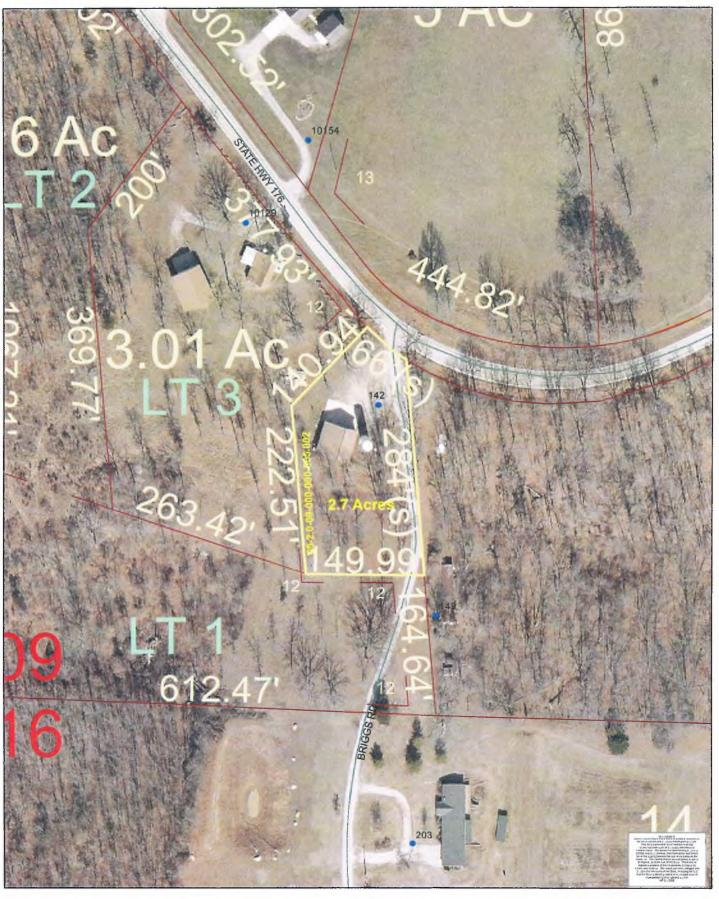


developed by The Schneider Corporation www.schneidercorp.com



N S

W-



Cono	ept	1 -	7-15
PH			
FY-		8.	- 19

13-14

APPLICATION FOR CONCEPT DIVISION III TANEY COUNTY PLANNING COMMISSION

The Concept Application is for the use of the Planning Staff and Commission to enable us to know the nature of the planned project. The official Division III Application for permit will be filed along with everything needed to complete your file, as listed on the Division III Procedure Checklist. Division III Applications: \$150.00, Special Use Applications: \$150.00.

NAME OF PROJECT: Jack & Sally's Gun Works (Gun Soles)
NAME OF APPLICANT: Jason Smith Ashlee Smith
(Must be owner of record)
SIGNATURE: Jasm Smith Allo DATE: 06/04/13 (Must be owner of record)
MAILING ADDRESS: 114 shawn Rd Kirbyville, MO 65679
TELEPHONE NUMBER: (417) 699 - 1442
Representative Information
NAME OF REPRESENTATIVE:
MAILING ADDRESS (rep.):
TELEPHONE NUMBER (rep.):

Revised 01/01/2010

Property Information

ACCESS TO PROPERTY (street # and name): 114 Shawh Rd, Kirbyville, Mo
65679
Number of Acres (or sq. ft. of lot size): <u>100'x 60</u>
PARCEL #:
SECTION:TOWNSHIP:RANGE:
NAME OF SUBDIVISION (if applicable): <u>Smoke Tree Hills</u>
Lot # (if applicable)BLOCK # _/oo
WITHIN 600' FROM THIS PROPERTY IS: (Check all land uses that apply)
□ Commercial □ Multi-Family
SEWAGE DISPOSAL SYSTEM: Treatment Plant Central Sewer: District #
WATER SUPPLY SYSTEM: Community Well Central: District #
DOES THE PROPERTY LIE IN THE 100-YEAR FLOOD PLAIN? Ves No
THIS REQUEST FALLS INTO ONE OR MORE OF THE FOLLOWING CATEGORIES:
 Residential Special Use Multi-Family Commercial Industrial Other – Explain:

Any proposed project that does not have a posted 911 address must be identified with a survey flag at the proposed access to the property. Failure to post the survey flag will result in a delay of the Public Hearing. Please give a description of your proposed project including all uses: (IMPORTANT: Make this description as complete as possible as your public notice will be based on the information provided here.)

We would like to use our workshop for yun sales + service.

This would include import, expect, and Storage of a small amount of Firearms.



Jack & Sally's Gunworks

W



Taney County, MO



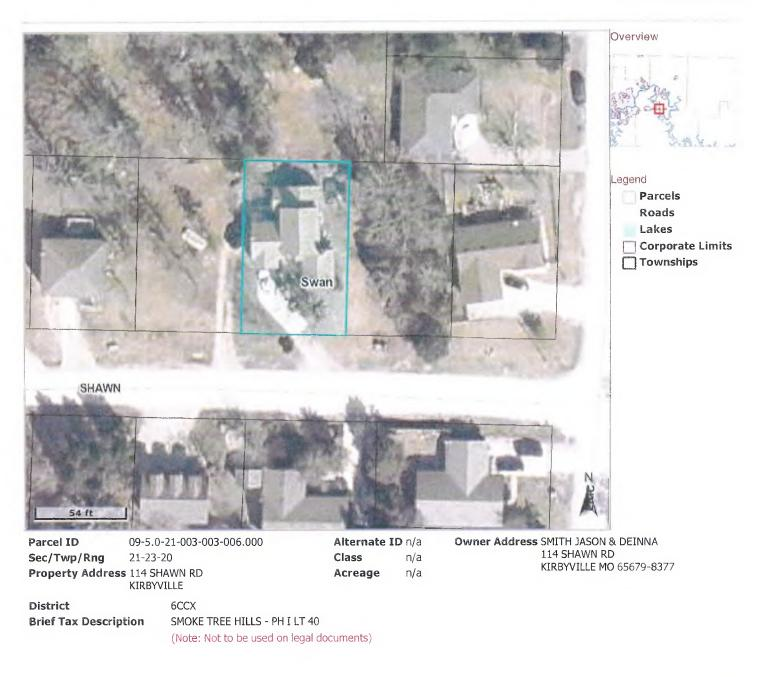
Date Created: 6/3/2013



Taney County, MO




Date Created: 6/3/2013



Last Data Upload: 6/2/2013 11:11:22 PM



developed by The Schneider Corporation Schneider www.schneidercorp.com



APPLICATION FOR CONCEPT DIVISION III TANEY COUNTY PLANNING COMMISSION

The Concept Application is for the use of the Planning Staff and Commission to enable us to know the nature of the planned project. The official Division III Application for permit will be filed along with everything needed to complete your file, as listed on the Division III Procedure Checklist. Division III Applications: \$150.00, Special Use Applications: \$150.00.

NAME OF PROJECT: COUNTRY PLAZA BOSINED Park
NAME OF APPLICANT: DENNIS & SAUNDIA Rodgers (Must be owner of record)
SIGNATURE: Columnation DATE: Colored DATE: C
MAILING ADDRESS: 1012 State Havy T Branson
TELEPHONE NUMBER: 417-331-2768 (CCII)
Representative Information

Representative Information

NAME OF REPRESENTATIVE: _____

MAILING ADDRESS (rep.): _____

TELEPHONE NUMBER (rep.):

Revised 01/01/2010

Property Information

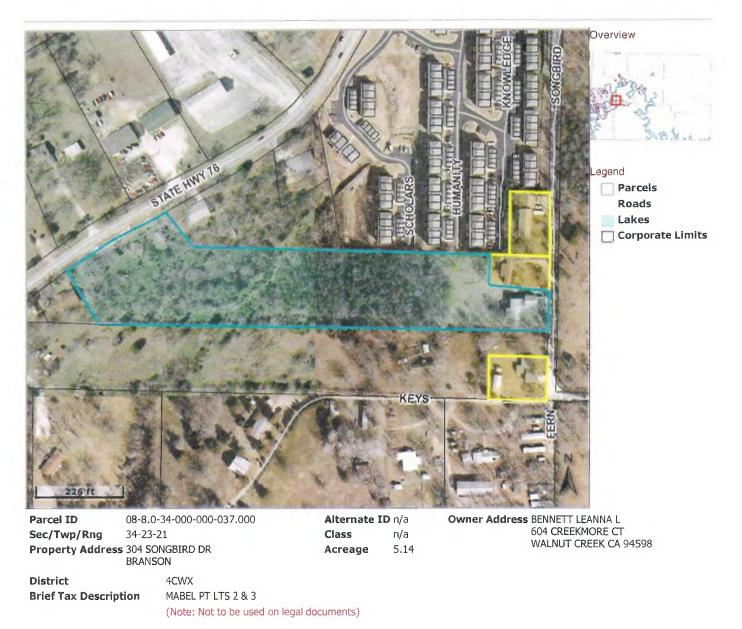
ACCESS TO PROPERTY (street # and name): Fust Hur 76
Number of Acres (or sq. ft. of lot size):
PARCEL #: 08,-8.0-34-000-000-034.000 (This number is on the top left hand corner of your property tax statement)
SECTION: <u>34</u> TOWNSHIP: <u>33</u> RANGE: <u>21</u>
NAME OF SUBDIVISION (if applicable): Mahe
Lot # (if applicable) $2+3$ BLOCK #
WITHIN 600' FROM THIS PROPERTY IS: (Check all land uses that apply)
SEWAGE DISPOSAL SYSTEM: □ Treatment Plant □ Individual ☑ Central Sewer: District # _2
WATER SUPPLY SYSTEM: □ Community Well □ Private Well ☑ Central: District #
DOES THE PROPERTY LIE IN THE 100-YEAR FLOOD PLAIN? Ves X No
THIS REQUEST FALLS INTO ONE OR MORE OF THE FOLLOWING CATEGORIES:
 Residential Multi-Family Commercial Industrial Special Use Other – Explain:

Any proposed project that does not have a posted 911 address must be identified with a survey flag at the proposed access to the property. Failure to post the survey flag will result in a delay of the Public Hearing. Please give a description of your proposed project including all uses: (IMPORTANT: Make this description as complete as possible as your public notice will be based on the information provided here.)

BUSILEDO DP 1220 0 POP ling 1 Dith N NOPI mmarci Opper + lower 51 OXIMA -Ciki Space Areas SOSI DOR AN ()P Delou) Commonity Siness Rental a -CC Dagen reak A 10 ice looms. their have NON SPERM Older COMM ľ ice em 1000 awary 19 atile With IA Sid NG DAV XW AR 30 PR Access NS



Date Created: 6/26/2013



Last Data Upload: 6/26/2013 2:58:36 AM



The Schneider Corporation



Country Plaza Business Park

