#### AGENDA

# TANEY COUNTY PLANNING COMMISSION PUBLIC HEARING MONDAY, February 8, 2016, 6:00 P.M. COUNTY COMMISSION HEARING ROOM TANEY COUNTY COURTHOUSE

### Call to Order:

Establishment of Quorum Election of 2016 Officers Explanation of Meeting Procedures Presentation of Exhibits

#### Old Business:

Acacia Club Affordable MHP Applicant's Continuation Request to March 14, 2016 Public Hearing Meeting

#### Public Hearing:

Acacia Club Affordable MHP Dollar General Store #16542

#### Annual Review of Permits Issued:

Administrator's Report; Year End Permit Summaries

#### New Business:

#### <u>Adjournment</u>

Copies of this notice may be obtained by contacting the Planning Office at the above address and phone number.

 Posted: 02/03/2012
 By: MP
 Time: 10:00 am

 Posted At: David St. entrance to the Taney County Courthouse bulletin board, outside the County Commission meeting room

 At the Taney County Courthouse and the office of Planning and Zoning.

### **Bob Atchley**

From:	Tim Davis [tim@davisbrotherslaw.com]
Sent:	Monday, January 25, 2016 7:13 PM
То:	Bob Atchley
Subject:	Re: Acacia Club: re-hearing

Bob,

Yes. Please continue the hearing to the next available date.

Many thanks.

Tim Davis

Disclaimer: The Missouri Bar Disciplinary Counsel requires all Missouri lawyers to notify all recipients of e-mail that (1) e-mail communication is not a secure method of communication, (2) any e-mail that is sent to you or by you may be copied and held by various computers it passes through as it goes from sender to recipient, (3) persons not participating in our communication may intercept our communications by improperly accessing your computer or my computer or even some computer unconnected to either of us which the e-mail passes through. I am communicating to you via e-mail because you have consented to receive communications via this medium. If you change your mind and want future communication to be sent in a different fashion, please advise me. The information contained in this email may be confidential or covered by attorney-client privilege and may be exempt from disclosure under applicable law. The contents of this email are intended only for the person(s) to whom it is addressed.

On Monday, January 25, 2016 10:03 AM, Bob Atchley <<u>boba@co.taney.mo.us</u>> wrote:

Hello Tim,

You are correct. A new Public Hearing is currently scheduled for 6:00 PM on Monday, February 8, 2016. The Public Hearing may be continued until the next available Public Hearing date of Monday, March 14, 2016. Do you wish for me to request that the Planning Commission continue the Public Hearing until Monday, March 14, 2016? Please advise.

Please feel free to contact me with additional questions or concerns. Thank you for your continued time and assistance.

Bob Atchley Taney County Planning Administrator P.O. Box 383 207 David Street Forsyth, MO 65653

Phone: (417) 546-7225 Fax: (417) 546-6861

From: Tim Davis [mailto:tim@davisbrotherslaw.com] Sent: Saturday, January 23, 2016 11:43 PM To: Bob Atchley Subject: Acacia Club: re-hearing

Bob,

I believe there will be another hearing on the Acadia Club application on February 8.

I cannot attend because I will be out of town. Could it be re-scheduled?

#### Tim Davis

Disclaimer: The Missouri Bar Disciplinary Counsel requires all Missouri lawyers to notify all recipients of e-mail that (1) e-mail communication is not a secure method of communication, (2) any e-mail that is sent to you or by you may be copied and held by various computers it passes through as it goes from sender to recipient, (3) persons not participating in our communication may intercept our communications by improperly accessing your computer or my computer or even some computer unconnected to either of us which the e-mail passes through. I am communicating to you via e-mail because you have consented to receive communications via this medium. If you change your mind and want future communication to be sent in a different fashion, please advise me. The information contained in this email may be confidential or covered by attorney-client privilege and may be exempt from disclosure under applicable law. The contents of this email are intended only for the person(s) to whom it is addressed.



# TANEY COUNTY PLANNING COMMISSION

# DIVISION III PERMIT STAFF REPORT

HEARING DATE:	February 8, 2016
CASE NUMBER:	2015-0026
PROJECT:	Acacia Club Affordable Mobile Home Park
APPLICANT:	JMS Property LLC – Steve Creedon
REPRESENTATIVE:	Timothy Davis
LOCATION:	The subject property is located along the southestern side of the 2100 through 2300 blocks of Acacia Club Road, Hollister, MO; Oliver Township; Section 13, Township 22, Range 22.
REQUEST:	The applicant, JMS Property LLC is requesting approval of a Division III Permit authorizing the development of the Acacia Club Affordable Mobile Home Park. The submitted site plan indicates an eighty-seven (87) unit mobile home park and associated green space and additional parking area.

## BACKGROUND and SITE HISTORY:

The property in question is currently a vacant meets and bounds described +/- 10.00 acre tract of land. The applicant, JMS Property LLC is requesting approval of the proposed Acacia Club Affordable Mobile Home Park.

On April 20, 2015 the Planning Commission denied the Preliminary Plat of Acacia Club Estates, which was a proposed thirty-four lot single-family residential subdivision. The Commission based its decision to disapprove the Preliminary Plat of Acacia Club Estates upon compatibility and safety concerns. The Commission expressed specific compatibility concerns regarding the proposed density of Acacia Club Estates, in relationship to adjoining properties. The proposed density of Acacia Club Estates was in excess of the density of neighboring subdivisions. The Commission also found that the layout of the Preliminary Plat of Acacia Club Estates would not properly protect the safety of the future lot owners within the subdivision and also of the community at large. The Commission expressed specific reservations regarding the placement of fifteen (15) new driveway access points off of Acacia Club Road.

On May 28, 2015, upon review of the Acacia Club Estates Minor Subdivision (proposed six (6) lot minor subdivision) the Planning Department Staff determined that the proposed plat was not in compliance with the provisions of the Development Guidance Code and the Subdivision Regulations. The Planning Administrator sent email correspondence to the Wolfe Surveying requesting that five (5) items be amended in order to ensure compliance with the regulations.

On June 30, 2015, upon review of an amended Acacia Club Estates Minor Subdivision plat (proposed six (6) lot minor subdivision) the Planning Department Staff determined that the proposed plat was in compliance with the provisions of the Development Guidance Code and the Subdivision Regulations. However, the Planning Administrator enumerated the required improvements that would be required prior to the approval of the plat in question. None of the enumerated improvements were completed and therefore the plat was not signed.

On November 4, 2015 Division I Permit # 2015-0180 was issued, authorizing the placement of a 16' x 80' mobile home to be served by on on-site wastewater treatment system (only tracts of land three acres or less in size require a septic permit per State regulations). The septic system has never been installed and a Certificate of Conformance (C of C) has not been issued by the Planning Department allowing for the occupancy of the mobile home.

The current application was approved for Concept on December 21, 2015.

## **GENERAL DESCRIPTION:**

The proposed Acacia Club Affordable Mobile Home Park will be located on a total of +/-10.00 acres (per the Assessor's information via Beacon). Per the submitted site plan, this mobile home park is proposing to provide for up to 87 spaces for mobile homes, with a density of over 8.7 mobile homes per acre.

## **REVIEW:**

The Development Guidance Code defines a Mobile Home Park as, "A tract of land used to accommodate three (3) or more mobile homes that remains under a single ownership. The units within the park are referred to as "spaces"."

As stated above, the proposed Acacia Club Affordable Mobile Home Park will be located on a total of +/- 10.00 acres (per the Assessor's information via Beacon). Per the submitted site plan, this mobile home park is proposing to provide for up to 87 spaces for mobile homes, with a density of over 8.7 mobile homes per acre. However, per the provisions of Appendix L (Mobile Homes) of the Development Guidance Code the maximum density of a mobile home park shall not exceed eight (8) homes per acre. Once the additional +/- 0.21 acres (5') of right-of-way along Acacia Club Road and Wisconsin Road is dedicated to the County the total property area will be reduced to a total area of +/-9.79 acres. Therefore the maximum density for the (=/- 9.79 acre) mobile home park shall be no more than a total of seventy-eight (78) mobile home spaces. The staff recommends that should the application be approved that a condition be placed upon the Decision of Record allowing no more than a total of seventy-eight (78) spaces.

The staff has requested that the surveyor indicate upon the Site Plan the area of the additional parking versus the area of the green space. Per the provisions of Appendix L, Section 2.4, "A combined storage parking area of at least two hundred (200) square feet for each mobile home shall be provided for the storage of boats, campers etc. Such storage parking areas are subject to the screening requirements of Appendix J, Parking Area Buffers."

The front setback requirement off of Acacia Club Road is 25'. Upon dedication of the 5 additional feet of right-of-way the mobile home spaces are currently shown being setback 20' from this front property line.

During the Concept Hearing the Planning Commission indicated a number of concerns to the representative regarding the Site Plan's noncompliance with the provisions of the Development Guidance Code. The staff has also advised the surveyor directly of these issues via email. However, as of the date of the writing of this staff report, the applicant has not submitted a revised site plan.

Per the provisions of Table J-1 (On-site Parking Performance Standards) of the Development Guidance Code, two (2) parking spaces are required per home unit with one (1) additional space for every two (2) home units as guest spaces. The Site Plan does comply with these minimum parking requirements.

The area in question is currently served by the Taney County Regional Sewer District. The Taney County Regional Sewer District will require the applicant to obtain a capacity analysis via the Sewer District's engineering firm, at the applicant's cost.

The Acacia Club Affordable Mobile Home Park will be much more densely developed than the neighboring single-family residential subdivision.

The area in question is served by a public water supply via the Missouri American Water Company.

The adjoining property to the north, east and west is Riverside Estates a single-family residential subdivision. The adjoining property to the south is primarily vacant.

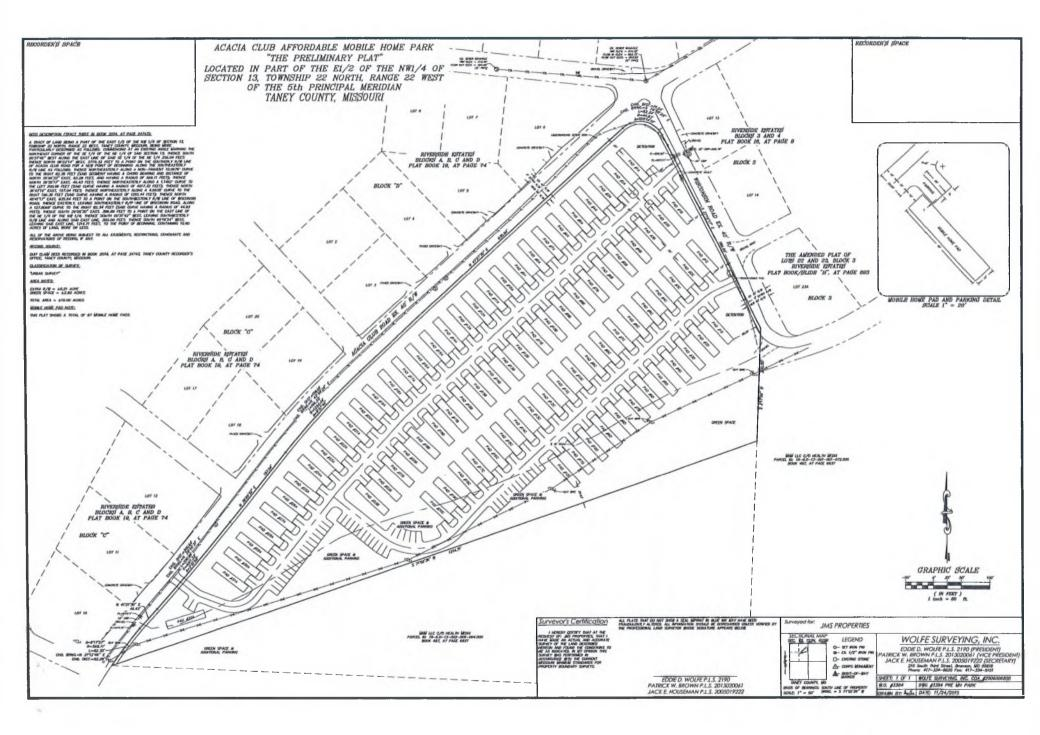
The project received a score of -37 on the Policy Checklist, out of a maximum possible score of 61. The relative policies receiving a negative score consist of off-site nuisances, emergency water supply, solid waste disposal service, waste disposal commitment, use compatibility, pedestrian circulation, development buffering, residential buffer / screening, residential privacy, traffic and lot coverage.

## STAFF RECOMMENDATIONS:

If the Taney County Planning Commission approves Division III Permit # 2015-0026, the following requirements shall apply, unless revised by the Planning Commission:

- 1. Compliance with the provisions of the Taney County Development Guidance Code and the Taney County Road Standards that include plans for the following:
  - a. Sediment and erosion control (Section 4.1.1)
  - b. Stormwater management (Appendix B Item 3)
  - c. Land Grading Permit for all disturbances of over one acre (Appendix F)
  - d. Utility easements and building line setbacks (Table 12)
  - e. Improvements with scale of buildings, streets, onsite parking and utilities.(Table 6)
  - f. A complete landscape and buffering plan showing the location, size and planting materials for all buffer yards, both adjacent to public rights-of-way and residential properties.
  - g. A traffic impact study shall be submitted to the Taney County Road and Bridge Department.
  - h. An engineering public improvement plan shall be submitted to and approved by the Taney County Road and Bridge Department prior to the completion of road improvements to Sunset Inn Road.
- 2. The Acacia Club Mobile Home Park shall accommodate no more than a maximum of seventy-eight (78) mobile homes.
- 3. Compliance letters from the Taney County Regional Sewer District, the Missouri American Water Company, the Taney County Road & Bridge Department, the Western Taney County Fire Protection District and the Missouri Department of Natural Resources (MoDNR) shall be submitted to the Planning Department Office, including all other entities which have requirements governing a development of this nature (Chapter VI-VII).
- 4. Five feet (5') of additional right-of-way shall be dedicated to Taney County upon both Acacia Club Road and Wisconsin Road.
- 5. Prior to the issuance of any Division I Permits for mobile home placement, the applicable private roadway(s) serving the mobile home in question shall either be constructed in compliance with Taney County Road & Bridge Standards or the applicants shall post an appropriate surety for 110% of the cost of construction, in compliance with the provisions of the Development Guidance Code.
- 6. A new curb shall be installed by the applicant along the southeastern portion of Acacia Club Road. This construction of this new curbed area and also the fifteen (15) driveway entrances shall be inspected by the Road & Bridge Department during construction, in order to ensure full compliance with the Road Standards.
- Division I Permits will be required for all applicable structures (both mobile homes and applicable accessory structures) in the development (Chapter 3 Sec. I Item B).

- 8. Prior to the issuance of Division I Permits, the applicants shall ensure that the applicable sewer and water connections are in place.
- All outside storage shall be limited to the designated Storage and Parking area. Travel Trailers, campers, boat and similar vehicle shall not be allowed on any mobile home space but shall be stored in the designated Storage and Parking Area. The parking and storage Area shall be screened on all sides via an opaque (privacy) fence.
- 10. This decision is subject to all existing easements.
- 11. This Decision of Record shall be filed with the Taney County Recorder of Deeds Office within 120 days or the approval shall expire (Chapter II Item 6).



Acacia Club Mobile Home Park	acia Club Mobile Home Park Permi			15-26	
Division III Relative Policy Scoring Sheet: Western Taney County		Performance Value	Importance Factor	Score	Section Score
Water Quality					
SEWAGE DISPOSAL	n/a=				
centralized system		2			
on-site treatment system(s) with adequate safeguards to mitigate pollution		1			
septic system of adequate design and capacity		0	5	2	10
proposed system may not provide adequate capacity		-1			
proposed solution may cause surface and/or ground water pollution		-2			
Environmental Policies					
SOIL LIMITATIONS	n/a=				
no known limitations		0			
potential limitations but mitigation acceptable		-1	3	0	0
mitigation inadequate		-2			
SLOPES	n/a≕				
NOTE: if residential, mark "x" in box					
development on slope under 30%		0			
slope exceeds 30% but is engineered and certified		-1	4	0	0
slope exceeds 30% and not engineered		-2			
WILDLIFE HABITAT AND FISHERIES	n/a=				
no impact on critical wildlife habitat or fisheries issues		0			
critical wildlife present but not threatened		-1	2	0	0
potential impact on critical wildlife habitat or fisheries		-2			
AIR QUALITY	n/a≕	X			
cannot cause impact		0			
could impact but appropriate abatement installed		-1	2		
could impact, no abatement or unknown impact		-2			
Land Use Compatibility					
OFF-SITE NUISANCES	n/a=				
no issues or nuisance(s) can be fully mitigated		0			
buffered and minimally mitigated		-1	5	-2	-10
cannot be mitigated		-2			
Compatibility Factors					
USE COMPATIBILITY	n/a=				
no conflicts / isolated property		0			
transparent change / change not readily noticeable		-1	4	-2	-8
impact readily apparent / out of place		-2			

Acacia Club Mobile Home Park	Perm	it#:		1	5-26
Division III Relative Policy Scoring Sheet: Western Taney County		Performance Value	Importance Factor	Score	Section Score
	n/a=	1.25			
lot coverage compatible with surrounding areas		0			
lot coverage exceeds surrounding areas by less than 50%		-1	1	-2	-2
lot coverage exceeds surrounding areas by more than 50%		-2			
BUILDING BULK AND SCALE	n/a=	X			
bulk / scale less than or equivalent to surrounding areas		0			
bulk / scale differs from surrounding areas but not obtrusive		-1	3		
bulk / scale significantly different from surrounding areas / obtrusive		-2			
BUILDING MATERIALS	n/a=	×			
proposed materials equivalent to existing surrounding structures		0			
proposed materials similar and should blend with existing structures		-1	2		
materials differ from surrounding structures and would be noticeable	- <u></u>	-2			
STRUCTURAL SCREENING OF ROOFTOP EQUIPMENT & VENTS	n/a=	X			
no rooftop equipment or vents		2			
blocked from view by structure design		1			
blocked from view using screening		0	1		
partially blocked from view		-1			
exposed / not blocked from view		-2			
STRUCTURAL SCREENING OF SOLID WASTE CONTAINERS	n/a=	X			
no on-site waste containers		2			
blocked from view by structure design		1			
blocked from view using screening		0	3		
partially blocked from view		-1			
exposed / not blocked from view		-2			
STRUCTURAL SCREENING OF OUTDOOR EQUIP, STORAGE, ETC.	n/a=	X			
no outdoor storage of equipment, materials, etc., or outdoor work areas		2		5	
blocked from view by structure design		1			
blocked from view using screening		0	3		
partially blocked from view		-1			
exposed / not blocked from view		-2			į
LANDSCAPED BUFFERS RESIDENTIAL	n/a=				
approved landscaped buffer between homes and all streets / roads / highways		2			
approved landscaped buffer from major roads / highways only		1			
minimal landscaped buffer, but compensates with expanse of land		0	2	-2	-4
no landscaped buffer between residences and local streets		-1			
no landscaped buffer from any road		-2			

Acacia Club Mobile Home Park	Permit#:			1	5-26
Division III Relative Policy Scoring Sheet: Western Taney County		Performance Value	Importance Factor	Score	Section Score
LANDSCAPED BUFFERS - INDUSTRIAL	n/a=	X		-	
approved landscaped buffer from public roads		0			
minimal landscaped buffer, but compensates with expanse of land		-1	3		
no landscaped buffer from public roads		-2			
Local Economic Development					
RIGHT TO FARM	n/a=	X			
does not limit existing agricultural uses / does not cause nuisance, predation		0			
does not limit existing agricultural uses, but may result in minor nuisance		-1	3		
potential impact(s) on existing agricultural land		-2			
RIGHT TO OPERATE	n/a=	X			
no viable impact on existing industrial uses by residential development		0			
potential impact but can be mitigated		-1	3		
potential impact on existing industrial uses with no mitigation		-2			
DIVERSIFICATION	n/a=	x			_
creates >=5 full-time, year-round jobs outside of recreation / resort sector		2			
creates full-time, year-round and seasonal jobs		1	5		
creates seasonal jobs only		0			
Site Planning, Design, Occupancy					
RESIDENTIAL PRIVACY	n/a=				
privacy provided by structural design, or not applicable		2			
privacy provided by structural screening		1			
privacy provided by landscaped buffers		0	2	-2	-4
privacy provided by open space		-1			
no acceptable or effective privacy buffering		-2			
MIXED-USE DEVELOPMENTS	n/a=	×			
uses / functions are compatible or not applicable		2			
uses / functions are integrated and separated based on compatibility		1			
uses / functions differ minimally and are not readily apparent		0	3		
uses / functions poorly integrated or separated		-1			
uses / functions mixed without regard to compatiblity factors		-2			
Commercial Development		_			
DEVELOPMENT PATTERNS	n/a=	x			
clustered development / sharing of parking, signs, ingress, egress, or not applicable		2			
some clustering and sharing patterns with good separation of facilities		1			
some clustering and sharing patterns with minimal separation of facilities		0	3		
clustered development with no appreciable sharing of facilities		-1			
unclustered development with no sharing or ability to share facilities		-2			

Acacia Club Mobile Home Park	cacia Club Mobile Home Park Permi			1	5-26
Division III Relative Policy Scoring Sheet: Western Taney County		Performance Value	Importance Factor	Score	Section Score
DEVELOPMENT BUFFERING	n/a=				
approved and effectively designed landscaped buffers between structures and all roads	5	2		111	
minimal landscaped buffering, but compensates with expanse of land		1			
minimal landscaped buffering			3	-2	-6
no landscaped buffering, but utilizes expanse of land		-1			
no or inadequate buffering or separation by land		-2			
Services - Capacity and Access		······			
TRAFFIC	n/a=				
no impact or insignificant impact on current traffic flows		0			
traffic flow increases expected but manageable using existing roads and road accesses	3	-1	2	-2	-4
traffic flow increases exceed current road capacities		-2			
EMERGENCY SERVICES	n/a=				
structure size and/or access can be serviced by emergency equipment		0			
structure size and/or access may impede but not hinder serviceability		-1	5	0	0
structure size and/or access could be problematic or non-serviceable	-	-2			
RIGHT-OF-WAY OF EXISTING ROADS	n/a=				
greater than 50 ft. right-of-way		1			
50 ft. right-of-way		0			-
40 ft. right-of-way		-1	5	1	5
less than 40 ft. right-of-way		-2			
Internal Improvements					
WATER SYSTEM SERVICE	n/a=				
central water system meeting DNR requirements for capacity, storage, design, etc.		2			
community well / water system meeting DNR requirements		1			
private wells meeting DNR requirements		0	3	2	6
private wells not meeting any established standards		-1			
individual / private wells		-2			
EMERGENCY WATER SUPPLY	n/a=				
fire hydrant system throughout development with adequate pressure and flow		0			
fire hydrant system with limited coverage		-1	5	-2	-10
no fire hydrant system		-2			
PEDESTRIAN CIRCULATION INFRASTRUCTURE	n/a=				
paved and dedicated walkways (no bicycles) provided throughout development		2			
paved walkways provided throughout development / maybe shared with bicycles		1	i i		
designated walkways provided but unpaved		0	4	-2	-8
no pedestrian walkways, but green space provided for pedestrian use		-1			
no designated pedestrian walkway areas		-2			

Acacia Club Mobile Home Park	Perm	it#:	1		5-26
Division III Relative Policy Scoring Sheet: Western Taney County		Performance Value	Importance Factor	Score	Section Score
PEDESTRIAN SAFETY	n/a=				
separation of pedestrian walkways from roadways by landscape or structural buffer		2			
separation of pedestrian walkways from roadways by open land buffer		1	2	0	0
pedestrian walkways abut roadways with no buffering / protection		0			
BICYCLE CIRCULATION	n/a=	1.1			
dedicated / separate bike-ways with signage, bike racks, trails		2			
bicycle lanes shared with pedestrian walkways but separated by markings / signs		1	1	0	0
no designated bike-ways		0			
UNDERGROUND UTILITIES n/a=					
all utilities are provided underground up to each building / structure		2		-	
all utilities traverse development underground but may be above ground from easen	nent	1			
utilities above ground but / over designated easements		0	4	2	8
utilities above ground and not within specific easements		-1			
no specific management of utilities		-2			
Open-Space Density					
USABLE OPEN SPACE	n/a=	1204			
residential developments (>25 units) include more than 25% open recreational space	е	2			
residential developments (>25 units) offer >10% but <25% open recreational space		1			
recreational area provided, but highly limited and not provided as open space		0	2	0	0
no designated recreational space provided, but open space available		-1			
no open recreational space provided		-2			
Solid Waste Disposal					
SOLID WASTE DISPOSAL SERVICE AVAILABILITY	n/a=				
weekly service is available and documentation of availability provided		0			
weekly service reportedly available but not documented		-1	5	-1	-5
centralized, on-site trash collection receptacles available		-2			
SOLID WASTE DISPOSAL SERVICE COMMITMENT	n/a=				
restrictive covenants provide for weekly disposal for each occupied structure		0			
services available but not a requirement documented in covenants		-1	5	-1	-5
not applicable / no pick-up service provided		-2			

Total Weighted Score= -37

Maximum Possible Score= 61

Actual Score as Percent of Maximum= -60.7%

Number of Negative Scores= 11

Negative Scores as % of All Applicable Scores= 50.0%

 Scoring Performed by:
 Date:

 Bob Atchley / Bonita Kissee
 January 5, 2016

# **Project:** Acacia Club Mobile Home Park

# Permit#: 15-26

	Policies Receiving a Negative Score
Importance Factor 5:	off-site nuisances emergency water supply waste disposal service waste disposal commitment
Importance Factor 4:	use compatibility pedestrian circulation
Importance Factor 3:	development buffering
Importance Factor 2:	residential buffer / screening residential privacy traffic
Importance Factor 1:	lot coverage
Scoring by:	Bob Atchley / Bonita Kissee

Date: January 5, 2016

# Project: Acacia Club Mobile Home Park

## Permit: 15-26

	Max. Possible	As Scored	%	Total Negative Scor	
Scoring	61	-37	-60.7%	11	50.0%
		Max.	As	Negative	Scores
		Possible	Scored	Number of	Percent
Importance Fact	tor 5	15	-15	4	57.1%
sewage disposal		10	10		
off-site nuisances		0	-10		
diversification					
emergency service	S	0	0		
right-of-way/roads		5	5		
emergency water	supply	0	-10		
waste disposal se	rvice	0	-5		
waste disposal co	mmitment	0	-5		
Importance Fact	tor 4	16	-8	2	50.0%
slopes		0	0		
use compatibility		0	-8		
pedestrian circula	tion	8	-8		
underground utilitie	es	8	8		
Importance Fact	or 3			1	33.3%
soil limitations		0	0		
building bulk/scale					
waste containers so	creening				
outdoor equip stora	ge				
industrial buffer / so	reening				
right to farm					
right to operate					
mixed-use developr	nents				
development patter	ns				
development buffe		6	-6		
water system servic		6	6		
Importance Fact	or 2	16	-12	3	50.0%
wildlife habitat and f	isheries	0	0		
air quality					
building materials					
residential buffer /		4	-4		
residential privacy		4	-4		
traffic		0	-4		
pedestrian safety		4	0		
usable open space		4	0		
Importance Fact	or 1	2	-2	1	50.0%
lot coverage		0	-2		
rooftop vents / equip	oment				
bicycle circulation	Pab Atablay ( Pan	2	0		

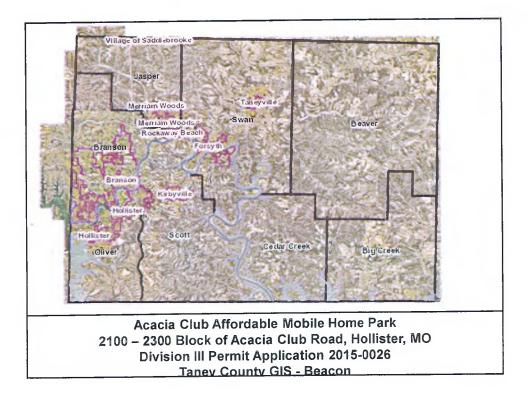
Scoring by:Bob Atchley / Bonita KisseeDate:January 5, 2016

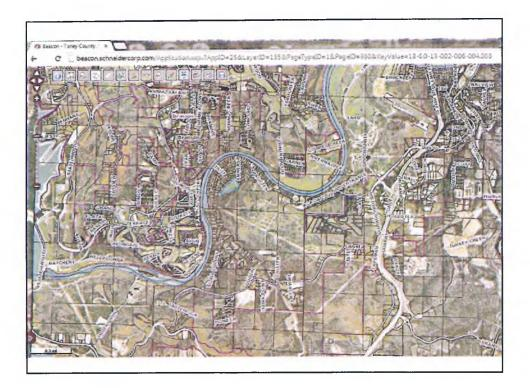
January 22, 2016 The Jarey Courty Planning Commission Jarey Courty Courthouse 132 Dawy Street Forsyth, Mo 65653 Towhomit may concern. My husband and Sume unable to attend a public hearing regarding the development of an affordable mobile home pork on prosperty located off acacia Club Rood. Prosperty We live on Wisconsin ford off acain lead Rand and we very much & gainst this development, Mast of mabile home portes we have been an "sye sore, not taken care of and a mess The homes acount this neighborhood an nicely Rept home, certot ge youthinking of ? Develap some nice new Rober nat this development. Our property will be worth less with this junk in the area, We have noticed here from & Binois becouse of the hice aren. We do not need this Rome park. regarding the above. Sincely, Sincerely, Christin a. Hitzman 417-334-6526



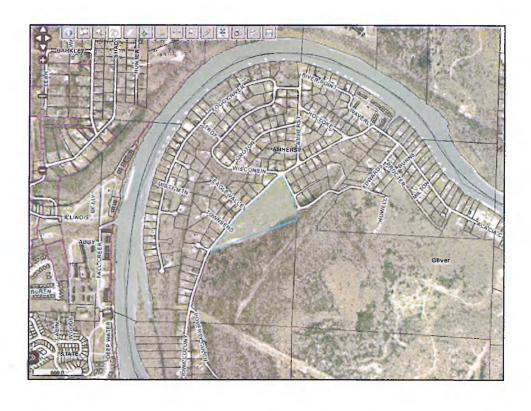
# Acacia Club Affordable Mobile Home Park

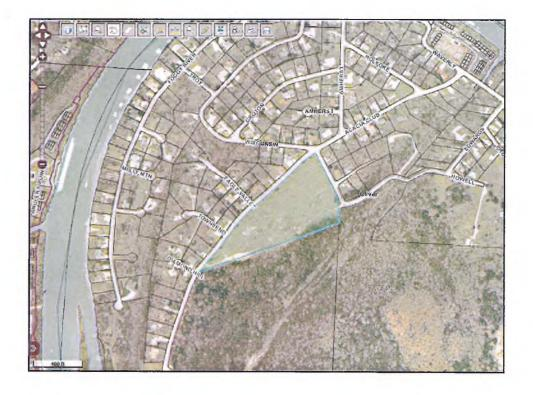


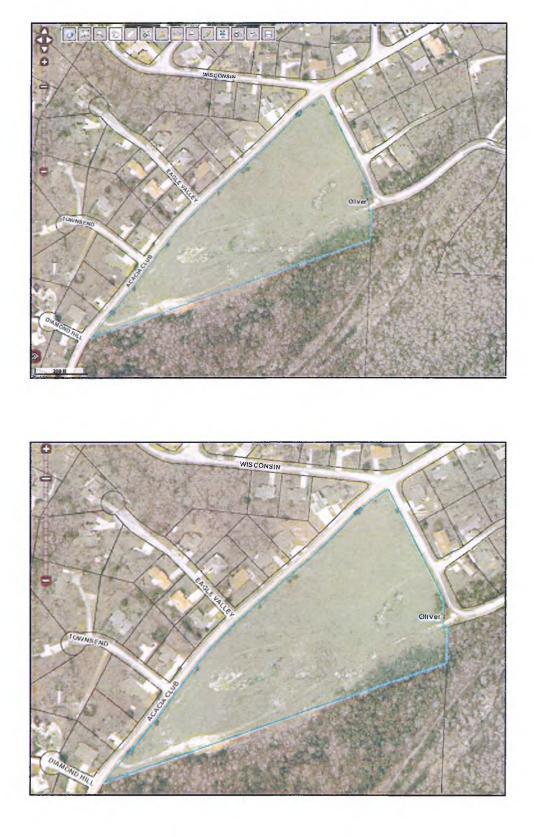


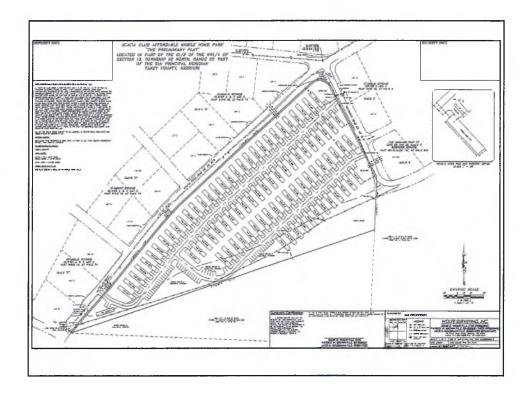


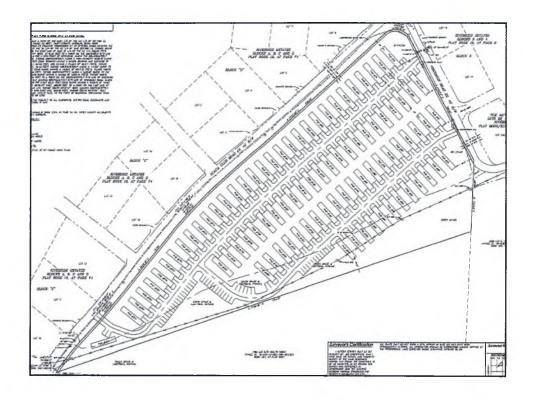
1











4

































# TANEY COUNTY PLANNING COMMISSION

# **DIVISION III PERMIT** STAFF REPORT

HEARING DATE:	February 8, 2016
CASE NUMBER:	2015-0027
PROJECT:	The Dollar General Store # 16542
APPLICANT / CURRENT OWNER:	NCY Properties, LLC – Nick Yiannios
REPRESENTATIVE:	RSBR Investments, LLC Rodney Parrott – Overland Engineering LLC
LOCATION:	The subject property is located at 920 State Highway 86, Ridgedale, MO; Oliver Township; Section 18, Township 21, Range 21.
REQUEST:	The representative, RSBR Investments, LLC is requesting approval of a Division III Permit allowing for the construction of an approximately 9,100 square foot metal building which will serve as a new location for the Dollar General Store.

## BACKGROUND and SITE HISTORY:

On December 23, 2015 the Taney County Planning Staff approved Minor Subdivision # 2015-0022, which created a two (2) lot minor subdivision named the Minor Subdivision of NCY Properties. Tract 1 is +/- 3.00 acres in size and Tract 2 is +/- 2.00 acres in size.

The subject property is Tract 1 of the Minor Subdivision of NCY Properties and contains +/- 3.00 acre (per the Minor Subdivision of NCY Properties), located in the 900 block of State Highway 86, Ridgedale, MO. The property contains an existing commercial entrance off of State Highway 86 which currently serves an existing commercial building located upon Tract 2 of the Minor Subdivision of NCY Properties.

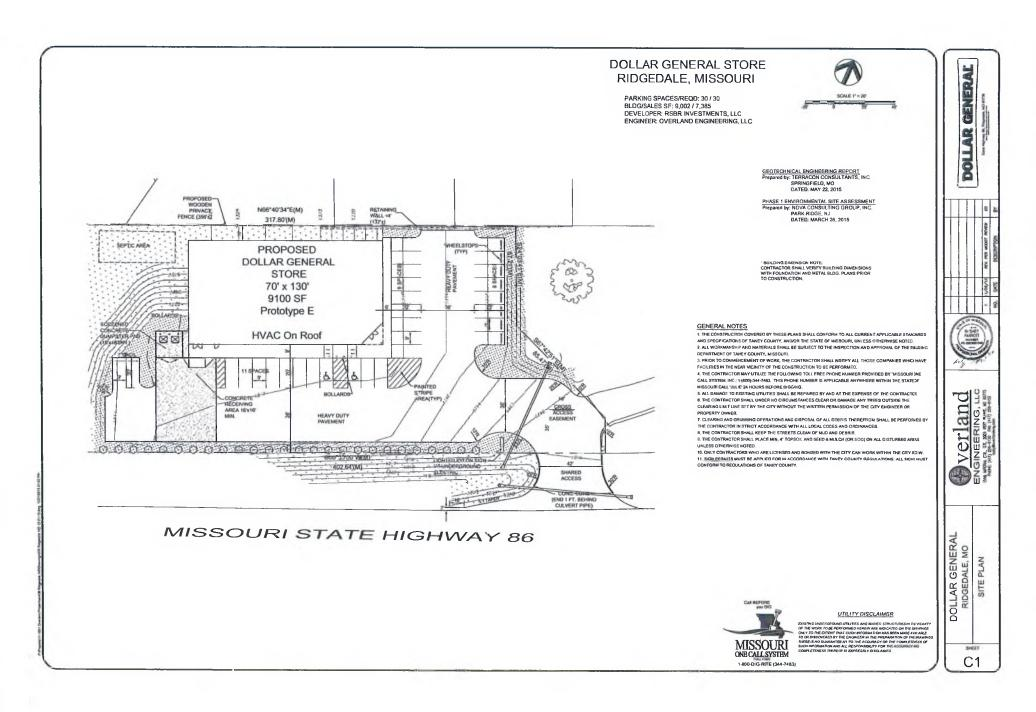
The representative is now requesting the Planning Commission approval of the Division III Permit application allowing for the construction of a 9,100 square foot building which will serve as a new location for the Dollar General Store, on Tract 1 of the Minor Subdivision of NCY Properties. The representative has indicated that the building will be a pre-engineered metal structure with a block front façade.

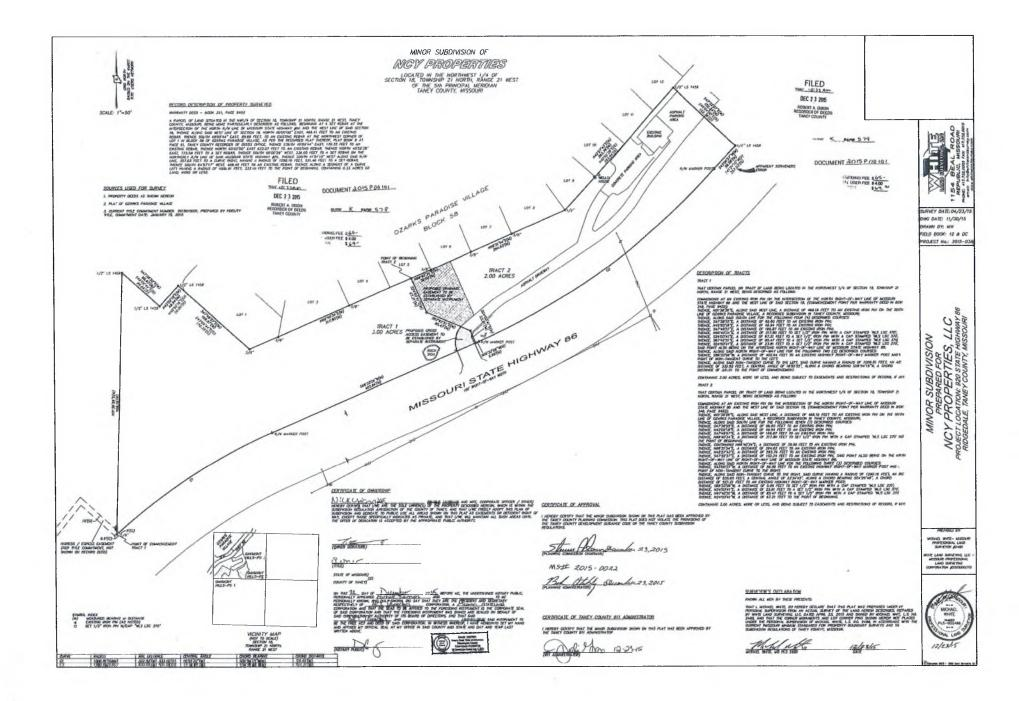
The current application was approved for Concept on December 21, 2015.

## STAFF RECOMMENDATIONS:

If the Taney County Planning Commission approves Division III Permit # 2015-0027, the following requirements shall apply, unless revised by the Planning Commission:

- 1. Compliance with the provisions of the Taney County Development Guidance Code and the Taney County Road Standards that include plans for the following:
  - a. Sediment and erosion control (Section 4.1.1).
  - b. Stormwater management or demonstration (Appendix B Item 3).
  - c. Land Grading Permit for all non-agricultural land disturbances of over one acre (Appendix F).
  - d. Utility easements and building line setbacks (Table 12).
  - e. Improvements with scale of buildings, streets, onsite parking and utilities (Table 6).
- 2. Compliance letters from the Western Taney County Fire Protection District and the On-Site Wastewater Permitting Division of the Planning Department shall be submitted to the Planning Department Office, including all other entities which have requirements governing a development of this nature (Chapter VI-VII).
- 3. This decision is subject to all existing easements.
- 4. Division II Permits shall be required for all applicable structures in the development (Chapter 3, Section 1, Item B).
- 5. Prior to the issuance of Division II Certificates of Conformance (C of Cs), the developer shall first present a Final Inspection from the Western Taney County Fire Protection District to the Taney County Planning Department Office.
- 6. This Decision of Record shall be filed with the Taney County Recorder's Office within 120 days or the approval shall expire (Chapter 2, Item 6).





Dollar General Store # 16542	General Store # 16542 Perm		15		5-27
Division III Relative Policy Scoring Sheet: Western Taney County Water Quality		Performance Value	Importance Factor	Score	Section Score
SEWAGE DISPOSAL					
centralized system		2			
on-site treatment system(s) with adequate safeguards to mitigate pollution		1			
septic system of adequate design and capacity		0	5	0	0
proposed system may not provide adequate capacity		-1			
proposed solution may cause surface and/or ground water pollution		-2			
Environmental Policies					
SOIL LIMITATIONS	n/a=	115			
no known limitations		0			
potential limitations but mitigation acceptable		-1	3	0	0
mitigation inadequate					
SLOPES	n/a=				
NOTE: if residential, mark "x" in box					
development on slope under 30%		0			
slope exceeds 30% but is engineered and certified		-1	4	0	0
slope exceeds 30% and not engineered		-2			
WILDLIFE HABITAT AND FISHERIES	n/a=				
no impact on critical wildlife habitat or fisheries issues		0			
critical wildlife present but not threatened		-1	2	0	0
potential impact on critical wildlife habitat or fisheries		-2			
AIR QUALITY	n/a=				
cannot cause impact		0			
could impact but appropriate abatement installed		-1	2	0	0
could impact, no abatement or unknown impact		-2			
Land Use Compatibility					
OFF-SITE NUISANCES	n/a=				
no issues or nuisance(s) can be fully mitigated		0			
buffered and minimally mitigated		-1	5	0	0
cannot be mitigated		-2			
Compatibility Factors					
USE COMPATIBILITY	n/a=				
no conflicts / isolated property		0			
transparent change / change not readily noticeable		-1	4	-1	-4
impact readily apparent / out of place		-2			

Dollar General Store # 16542	Perm	it#:		1	5-27
Division III Relative Policy Scoring Sheet: Western Taney County		Performance Value	Importance Factor	Score	Section Score
LOT COVERAGE	n/a=				
lot coverage compatible with surrounding areas		0			
lot coverage exceeds surrounding areas by less than 50%		-1	1	0	0
lot coverage exceeds surrounding areas by more than 50%		-2			
BUILDING BULK AND SCALE	n/a=				
bulk / scale less than or equivalent to surrounding areas		0			
bulk / scale differs from surrounding areas but not obtrusive		-1	3	0	0
bulk / scale significantly different from surrounding areas / obtrusive		-2			
BUILDING MATERIALS	n/a≃	x		_	
proposed materials equivalent to existing surrounding structures		0			
proposed materials similar and should blend with existing structures		-1	2		
materials differ from surrounding structures and would be noticeable		-2			
STRUCTURAL SCREENING OF ROOFTOP EQUIPMENT & VENTS	n/a=	x		_	
no rooftop equipment or vents		2			
blocked from view by structure design		1			
blocked from view using screening		0	1		
partially blocked from view		-1			
exposed / not blocked from view		-2			
STRUCTURAL SCREENING OF SOLID WASTE CONTAINERS	n/a=	X			
no on-site waste containers		2			
blocked from view by structure design		1			
blocked from view using screening		0	3		
partially blocked from view		-1			
exposed / not blocked from view		-2			
STRUCTURAL SCREENING OF OUTDOOR EQUIP, STORAGE, ETC.	n/a=	x			
no outdoor storage of equipment, materials, etc., or outdoor work areas		2		-	
blocked from view by structure design		1			
blocked from view using screening		0	3		
partially blocked from view		-1			
exposed / not blocked from view		-2			
ANDSCAPED BUFFERS RESIDENTIAL	n/a=	x			
approved landscaped buffer between homes and all streets / roads / highways		2			
approved landscaped buffer from major roads / highways only		1			
minimal landscaped buffer, but compensates with expanse of land		0	2		
no landscaped buffer between residences and local streets		-1			

no landscaped buffer from any road

-2

Dollar General Store # 16542	Permit#:		15-27		
Division ill Relative Policy Scoring Sheet: Western Taney County		Performance Value	Importance Factor	Score	Section Score
LANDSCAPED BUFFERS - INDUSTRIAL	n/a=	X			
approved landscaped buffer from public roads		0			
minimal landscaped buffer, but compensates with expanse of land		-1	3		
no landscaped buffer from public roads		-2			
Local Economic Development					
RIGHT TO FARM	n/a=	X			
does not limit existing agricultural uses / does not cause nuisance, predation		0			
does not limit existing agricultural uses, but may result in minor nuisance		-1	3		
potential impact(s) on existing agricultural land		-2			
RIGHT TO OPERATE	n/a=	X			
no viable impact on existing industrial uses by residential development		0			
potential impact but can be mitigated		-1	3		
potential impact on existing industrial uses with no mitigation		-2			
DIVERSIFICATION	n/a=	6.75			
creates >=5 full-time, year-round jobs outside of recreation / resort sector		2			
creates full-time, year-round and seasonal jobs		1	5	1	5
creates seasonal jobs only		0			
Site Planning, Design, Occupancy					- ···
RESIDENTIAL PRIVACY	n/a=	х	•		
privacy provided by structural design, or not applicable		2			
privacy provided by structural screening		1			
privacy provided by landscaped buffers		0	2		
privacy provided by open space		-1	1 1		
no acceptable or effective privacy buffering		-2			
MIXED-USE DEVELOPMENTS	n/a=	x			-
uses / functions are compatible or not applicable		2			
uses / functions are integrated and separated based on compatibility		1			
uses / functions differ minimally and are not readily apparent		0	3		
uses / functions poorly integrated or separated		-1			
uses / functions mixed without regard to compatiblity factors		-2			
Commercial Development					
DEVELOPMENT PATTERNS	n/a=	x			
clustered development / sharing of parking, signs, ingress, egress, or not applicable		2	ſ		
some clustering and sharing patterns with good separation of facilities		1			
some clustering and sharing patterns with minimal separation of facilities		0	3		
clustered development with no appreciable sharing of facilities		-1			
unclustered development with no sharing or ability to share facilities		-2			

Dollar General Store # 16542	Permit#:		15-27		<mark>5-2</mark> 7
Division III Relative Policy Scoring Sheet: Western Taney County		Performance Value	Importance Factor	Score	Section Score
DEVELOPMENT BUFFERING	n/a=	x			
approved and effectively designed landscaped buffers between structures and all re-	oads	2			
minimal landscaped buffering, but compensates with expanse of land		1			
minimal landscaped buffering		0	3		
no landscaped buffering, but utilizes expanse of land		-1			
no or inadequate buffering or separation by land		-2			
Services - Capacity and Access					
TRAFFIC	n/a=				
no impact or insignificant impact on current traffic flows		0		107	
traffic flow increases expected but manageable using existing roads and road acce	sses	-1	2	-1	-2
traffic flow increases exceed current road capacities		-2			
EMERGENCY SERVICES	n/a=				
structure size and/or access can be serviced by emergency equipment		0		-	
structure size and/or access may impede but not hinder serviceability		-1	5	0	0
structure size and/or access could be problematic or non-serviceable		-2			
RIGHT-OF-WAY OF EXISTING ROADS	1				
greater than 50 ft. right-of-way		1			
50 ft. right-of-way		0	_		
40 ft. right-of-way		-1	5	1	5
less than 40 ft. right-of-way		-2			
Internal Improvements					
WATER SYSTEM SERVICE	n/a=				
central water system meeting DNR requirements for capacity, storage, design, etc.		2			
community well / water system meeting DNR requirements		1			
private wells meeting DNR requirements		0	3	1	3
private wells not meeting any established standards		-1			
individual / private wells		-2			
EMERGENCY WATER SUPPLY	n/a <b>≕</b>		<u>-</u>		
fire hydrant system throughout development with adequate pressure and flow		0			
fire hydrant system with limited coverage		-1	5	-2	-10
no fire hydrant system		-2			
PEDESTRIAN CIRCULATION INFRASTRUCTURE	n/a=	x			
paved and dedicated walkways (no bicycles) provided throughout development		2			
paved walkways provided throughout development / maybe shared with bicycles		1			
designated walkways provided but unpaved		0	4		
no pedestrian walkways, but green space provided for pedestrian use		-1			
no designated pedestrian walkway areas		-2			

Dollar General Store # 16542	Permit#:		15-27		
Division III Relative Policy Scoring Sheet: Western Taney County		Performance Value	Importance Factor	Score	Section Score
PEDESTRIAN SAFETY	n/a=	X			
separation of pedestrian walkways from roadways by landscape or structural buffer		2			
separation of pedestrian walkways from roadways by open land buffer		1	2		
pedestrian walkways abut roadways with no buffering / protection		0			
BICYCLE CIRCULATION	n/a=	X			
dedicated / separate bike-ways with signage, bike racks, trails		2			
bicycle lanes shared with pedestrian walkways but separated by markings / signs		1	1		
no designated bike-ways		0			
UNDERGROUND UTILITIES	n/a=				
all utilities are provided underground up to each building / structure		2			
all utilities traverse development underground but may be above ground from easer	ment	1		1	4
utilities above ground but / over designated easements		0	4		
utilities above ground and not within specific easements		-1			
no specific management of utilities		-2			
Open-Space Density					
USABLE OPEN SPACE	n/a=	X			
residential developments (>25 units) include more than 25% open recreational space		2			
residential developments (>25 units) offer >10% but <25% open recreational space		1			
recreational area provided, but highly limited and not provided as open space		0	2		
no designated recreational space provided, but open space available		-1			
no open recreational space provided		-2			
Solid Waste Disposal					
SOLID WASTE DISPOSAL SERVICE AVAILABILITY	n/a=			,	
weekly service is available and documentation of availability provided		0			
weekly service reportedly available but not documented		-1	5	-1	-5
centralized, on-site trash collection receptacles available		-2			
SOLID WASTE DISPOSAL SERVICE COMMITMENT	n/a=	X			
restrictive covenants provide for weekly disposal for each occupied structure		0			
services available but not a requirement documented in covenants		-1	5		
not applicable / no pick-up service provided		-2			

Total Weighted Score= -4

Maximum Possible Score= 39

Actual Score as Percent of Maximum= -10.3%

Number of Negative Scores= 4

Negative Scores as % of All Applicable Scores= 23.5%

Date:

January 5, 2016

Bob Atchley / Bonita Kissee

Scoring Performed by:

## Project: Dollar General Store # 16542

## Permit#: 15-27

	Policies Receiving a Negative Score				
Importance Factor 5:	emergency water supply waste disposal service				
Importance Factor 4:	use compatibility				
Importance Factor 3:	none				
Importance Factor 2:	traffic				
Importance Factor 1:	none				
Scoring by: Date:	Bob Atchley / Bonita Kissee January 5, 2016				

## Project: Dollar General Store # 16542

Permit: 15-27

•	Max. Possible	As Scored	%	Total Negative Scores	
Scoring	39	-4	-10.3%	4	23.5%
		Max.	As	Negative	Scores
		Possible	Scored	Number of	Percent
Importance Fac	tor 5	25	-5	2	28.6%
sewage disposal		10	0		
off-site nuisances		0	0		
diversification		10	5		
emergency service	s	0	0		
right-of-way/roads		5	5		
emergency water	supply	0	-10		
waste disposal se	rvice	0	-5		
waste disposal com					
Importance Fact	tor 4		1	1	33.3%
slopes		0	0		
use compatibility	······	0	-4		
pedestrian circulation	on				
underground utilitie	es	8	4		
Importance Fact	tor 3	6	3		
soil limitations		0	0		
building bulk/scale		0	0		
waste containers so	creening				
outdoor equip stora	ge				
industrial buffer / so	reening				
right to farm					
right to operate					
mixed-use developr	ments				
development patter	ns				
development buffer	ing				
water system servic	e	6	3		
Importance Fact	or 2	0	-2	1	33.3%
wildlife habitat and f	isheries	0	0		
air quality		0	0		
building materials					
residential buffer / s	creening				
residential privacy					
traffic		0	-2		
pedestrian safety					
usable open space				<u> </u>	
Importance Factor	or 1				
lot coverage		0	0		
rooftop vents / equip	oment				
bicycle circulation					

Scoring by:Bob Atchley / Bonita KisseeDate:January 5, 2016

