

#### TANEY COUNTY PLANNING COMMISSION

P. O. Box 383 • Forsyth, Missouri 65653

Phone: 417 546-7225 / 7226 • Fax: 417 546-6861

website: www.taneycounty.org

# AGENDA TANEY COUNTY PLANNING COMMISSION REGULAR MEETING MONDAY, MARCH 18, 2013, 6:00 P.M. COUNTY COMMISSION HEARING ROOM TANEY COUNTY COURTHOUSE

#### Call to Order:

Establishment of Quorum Explanation of Meeting Procedures Presentation of Exhibits

#### Review and Action:

Minutes, February 2013

#### Final Vote:

Padgett Landscape Products Supply

#### Concepts:

Stateline Gun Range His House Bed and Breakfast Sycamore Family Ranch

#### Old and New Business:

**Tentative** 

Adjournment.



#### TANEY COUNTY PLANNING COMMISSION

P. O. Box 383 • Forsyth, Missouri 65653

Phone: 417 546-7225 / 7226 • Fax: 417 546-6861

website: www.taneycounty.org

# MINUTES TANEY COUNTY PLANNING COMMISSION PUBLIC HEARING/WORK SESSION MONDAY, FEBRUARY 11, 2013, 6:00 P.M. COUNTY COMMISSION HEARING ROOM TANEY COUNTY COURTHOUSE

#### Call to Order:

Chairman Rick Treese called the meeting to order at 6:00 p.m. A quorum was established with seven members present. They were: Rick Treese, Randy Haes, Ronnie Melton, Steve Adams, Rick Caudill, Dave Stewart, and Mike Scofield. Staff present: Bob Atchley and Bonita Kissee.

Mr. Stewart made a motion not to read the meeting procedures since there was no public present. Ronnie Melton seconded the vote to suspend the reading of the procedures was unanimous.

#### Annual Review of Permits Issued:

Mr. Atchley gave a synopsis of the year end report. Mr. Treese complimented Mr. Atchley on the report. Mr. Stewart made a motion to accept the report. Rick Caudill seconded. The vote to accept the year end report was unanimous.

Mr. Atchley explained his goals for the coming year which included finishing the new Code and work on a new master plan. The new regulations are in draft form and Mr. Atchley is hopeful that it will be possible to transition into a more traditional type of zoning. He asked for input from the Commission. Mr. Stewart stated that he is not in favor of a traditional type of zoning. He would like a new policy checklist implemented. Discussion followed with Mr. Atchley explaining the definition of traditional zoning. Mr. Treese asked for some general terms on paper showing the differences between performance and traditional zoning. Mr. Atchley will have this by the next meeting.

Mr. Atchley presented a proposal of parking requirements for nightly rental if the Planning Commission chooses to amend the current amendment before the County Commission.

#### Public Hearing:

There was no public present.

#### Old and New Business:

Mr. Atchley reported that the County Commission approved the amendment of Appendix Q regarding the zoning map change. But they have not yet approved the nightly rental amendment.

#### Adjournment:

With no other business on the agenda for February 11, 2013 the meeting adjourned at 7:11 p.m.



#### Taney County Planning Commission

P. O. Box 383 • Forsyth, Missouri 65653

Phone: 417 546-7225 / 7226 • Fax: 417 546-6861

website: www.taneycounty.org

# MINUTES TANEY COUNTY PLANNING COMMISSION REGULAR MEETING/WORK SESSION TUESDAY, FEBRUARY 19, 2013, 6:00 P.M. COUNTY COMMISSION HEARING ROOM TANEY COUNTY COURTHOUSE

#### Call to Order:

Chairman Rick Treese called the meeting to order at 6:00 p.m. A quorum was established with six members present. They were: Rick Treese, Randy Haes, Ronnie Melton, Steve Adams, Mike Scofield, and Dave Stewart. Staff present: Bob Atchley and Bonita Kissee.

Mr. Atchley read a statement outlining the procedures for the meeting.

#### Review and Action:

Minutes: January 2013; with no additions or corrections a motion was made by Ronnie Melton to approve the minutes as written. Seconded by Steve Adams. The vote to approve the minutes was unanimous.

#### Codebook Discussion:

Mr. Atchley presented a comparison between performance and traditional zoning. Discussion followed regarding conditional use permits, and zoning maps. Mr. Atchley explained that the reason for this discussion is that the County Commission asked that he rewrite the current Code. Mr. Treese asked if this type of zoning would "open the flood gates" to anyone who would want to rezone their property commercial. Mr. Atchley answered that it could, and then discussed planned unit developments. He explained that in Christian County when he helped them switch over to traditional zoning that they started with the zoning map and asked people to come in and actually view their individual property. Enforcement was discussed. The Commission discussed allowing Mr. Atchley to proceed writing the new Code to be presented for review at a later date. Mr. Stewart made a motion to allow Mr. Atchely to continue working on the new Code. Mr. Adams seconded. The vote was unanimous.

Discussion followed regarding whether there is a need to continue to amend the current Code.

#### Old and New Business:

No discussion.

#### Adjournment:

With no other business on the agenda for February 19, 2013 the meeting adjourned at 6:51 p.m.



#### TANEY COUNTY PLANNING COMMISSION

P. O. Box 383 • Forsyth, Missouri 65653

Phone: 417 546-7225 / 7226 • Fax: 417 546-6861

website: www.taneycounty.org

13-2

# APPLICATION FOR CONCEPT DIVISION III TANEY COUNTY PLANNING COMMISSION

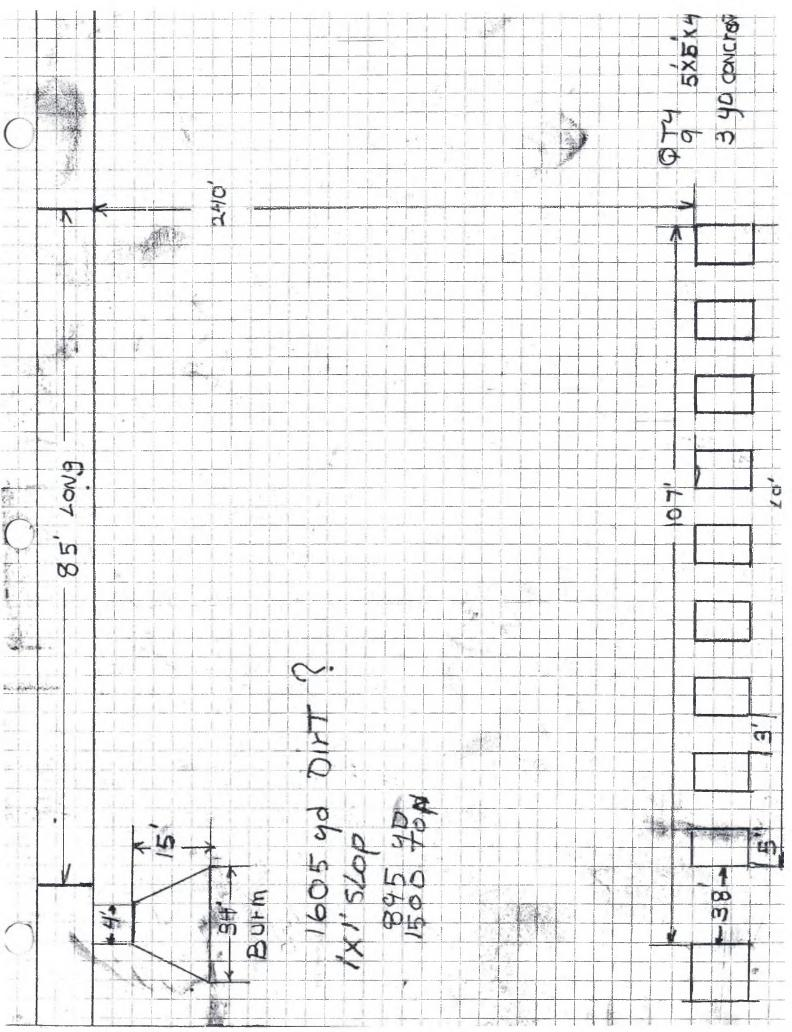
The Concept Application is for the use of the Planning Staff and Commission to enable us to know the nature of the planned project. The official Division III Application for permit will be filed along with everything needed to complete your file, as listed on the Division III Procedure Checklist. Division III Applications: \$150.00, Special Use Applications: \$150.00.

NAME OF PROJECT: AFFORDABLE GUN KANGE
NAME OF APPLICANT:   ERRY L FILCZER  (Must be owner of record)
SIGNATURE:
MAILING ADDRESS: 1505 STATELINE RD KRIBYVILLE 650
TELEPHONE NUMBER: 417-332-8889  Fax - 417-332-3611
Representative Information
NAME OF REPRESENTATIVE:
MAILING ADDRESS (rep.):
TELEPHONE NUMBER (rep.):

## **Property Information**

ACCESS TO PROPERTY (street # and name): 1505 Stateline 7
Number of Acres (or sq. ft. of lot size): 3 acres.
PARCEL #: 2 - 1.0 - 0.0 - 0.0 - 0.0 - 0.0 - 0.0 - 0.0 (Parcel # MUST be on permit. Example: 00-0.0-000-000-000.000. This number is on top left hand corner of property tax statement. If you have not paid taxes on property, must have name of previous owner of property.)
SECTION: TOWNSHIP: _a\ RANGE: ac
NAME OF SUBDIVISION (if applicable):
Lot # (if applicable)BLOCK #
WITHIN 600' FROM THIS PROPERTY IS:
SEWAGE DISPOSAL SYSTEM:  □ Treatment Plant □ Central Sewer: District #
WATER SUPPLY SYSTEM:  □ Community Well  □ Central: District #
DOES THE PROPERTY LIE IN THE 100-YEAR FLOOD PLAIN?   Yes
THIS REQUEST FALLS INTO ONE OR MORE OF THE FOLLOWING  CATEGORIES:
<ul> <li>□ Residential</li> <li>□ Special Use</li> <li>□ Other - Explain:</li> </ul>

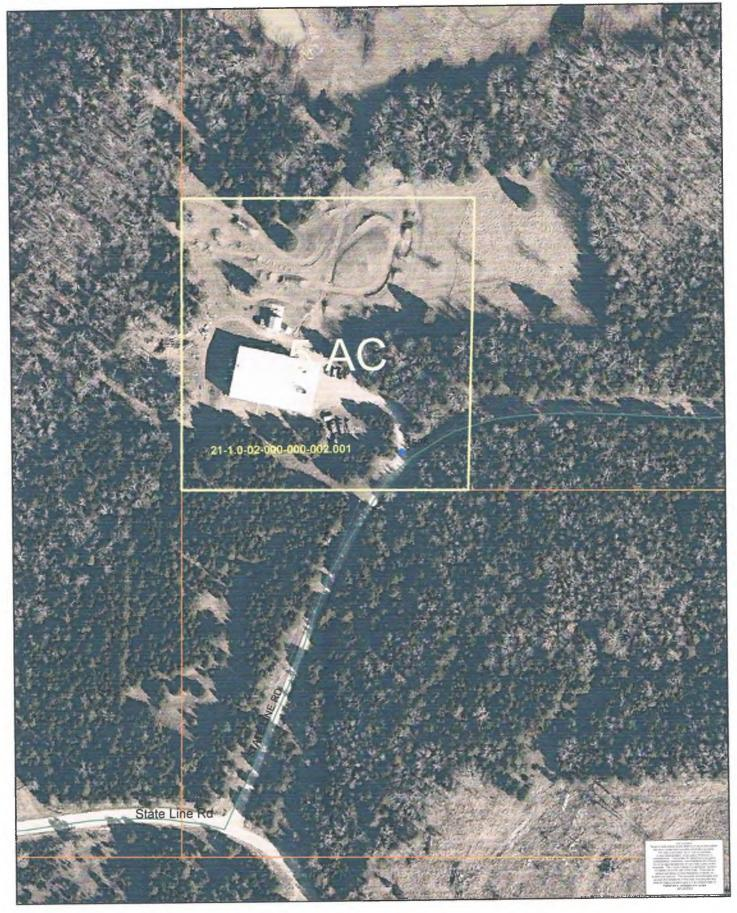
Any proposed project that does not have a posted 911 address must be identified with a survey flag at the proposed access to the property. Failure to post the survey flag will result in a delay of the Public Hearing. Please give a description of your proposed project including all uses: (IMPORTANT: Make this description as complete as possible as your public notice will be based on the information					
provided here.)		Cur	River		
EUI	KIOOK	GUN	VALOC		
With	Jaar &	Carport	with equit	(eusa	
70'	( 0	,	1,		
	<del>''</del>				





## State Line Gun Range





13.3

# APPLICATION FOR CONCEPT DIVISION III TANEY COUNTY PLANNING COMMISSION

The Concept Application is for the use of the Planning Staff and Commission to enable us to know the nature of the planned project. The official Division III Application for permit will be filed along with everything needed to complete your file, as listed on the Division III Procedure Checklist. Division III Applications: \$150.00, Special Use Applications: \$150.00.

NAME OF PROJECT: His House Beal & Buckfast
NAME OF APPLICANT: Gary & Norma Smalley (Must be owner of record)
SIGNATURE: Hary & Morning Smaller 1-24-013  (Must be owner of record)
MAILING ADDRESS: 129 Pinchurst Drive, Branson, MO.
TELEPHONE NUMBER: 4/7-294-0827
Representative Information  NAME OF REPRESENTATIVE:
MAILING ADDRESS (rep.): 101 Colonial St. Bousa MD 69616
TELEPHONE NUMBER (rep.): 4/1 294 JSOH

## **Property Information**

ACCESS TO PROPERTY (street # and name):
1482 Lakestore Dr. Blanson, MO 65616
Number of Acres (or sq. ft. of lot size): 151. 92 × 199.77 IRR
PARCEL #: 08-8.0-28-000-000-086.002  (This number is on the top left hand corner of your property tax statement)
SECTION: $28$ TOWNSHIP: $23$ RANGE: $21$
NAME OF SUBDIVISION (if applicable):
Lot # (if applicable)BLOCK #
WITHIN 600' FROM THIS PROPERTY IS: (Check all land uses that apply)
✓ Commercial ✓ Multi-Family ✓ Residential ☐ Agricultural ☐ Multi-Use ☐ Municipality
SEWAGE DISPOSAL SYSTEM:
□ Treatment Plant □ Central Sewer: District # Tawoy Carty Regional Surer District
WATER SUPPLY SYSTEM:
□ Community Well ✓ Private Well
☐ Central: District #
DOES THE PROPERTY LIE IN THE 100-YEAR FLOOD PLAIN? ☐ Yes ☑ No
THIS REQUEST FALLS INTO ONE OR MORE OF THE FOLLOWING CATEGORIES:
☐ Residential ☐ Multi-Family ☐ Commercial ☐ Industrial ☐ Special Use ☐ Other — Explain:

Revised 12/19/03



Date Created: 1/22/2013



Parcel ID Sec/Twp/Rng 08-8.0-28-000-000-086.002

Property Address 1482 LAKE SHORE DR

28-23-21

**BRANSON** 

Class Acreage Owner Address SMALLEY GARY T & NORMA J 1482 LAKESHORE DR BRANSON MO 65616

**District** 

4CWX

**Brief Tax Description** 

PT GOV LT 5 SWSE4 1482 lakeshore dr

(Note: Not to be used on legal documents)

Last Data Upload: 1/22/2013 2:58:02 AM

Alternate ID n/a

n/a

n/a



developed by The Schneider Corporation Schneider www.schneidercorp.com





#134

# APPLICATION FOR CONCEPT DIVISION III TANEY COUNTY PLANNING COMMISSION

The Concept Application is for the use of the Planning Staff and Commission to enable us to know the nature of the planned project. The official Division III Application for permit will be filed along with everything needed to complete your file, as listed on the Division III Procedure Checklist. Division III Applications: \$150.00, Special Use Applications: \$150.00.

NAME OF PROJECT: 5YCAMORE FAMILY RANCH
NAME OF APPLICANT: MARIE FULKERSON  (Must be owner of record)
SIGNATURE: Talks DATE: 2/26/13  (Must be owner of record)
MAILING ADDRESS: 2657 SUNSET INN ROAD
TELEPHONE NUMBER: 417-230-1171
Representative Information  NAME OF REPRESENTATIVE: MICHAEL BUTTON
MAILING ADDRESS (rep.): 539 ARIZONA DRIVE, BRANSON, MC
TELEPHONE NUMBER (rep.): 816-914-4963

### **Property Information**

ACCESS TO PROPERTY (Street # and name).
2657 SUNSET INN ROAD & 2325 SUNSET INN ROAD
Number of Acres (or sq. ft. of lot size): 139.39 + total  139.
NAME OF SUBDIVISION (if applicable):
Lot # (if applicable)BLOCK #
WITHIN 600' FROM THIS PROPERTY IS: (Check all land uses that apply)
Commercial   Multi-Family Residential Agricultural   Municipality   Municipality
SEWAGE DISPOSAL SYSTEM:  □ Treatment Plant □ Central Sewer: District #
WATER SUPPLY SYSTEM:  ☐ Community Well ☐ Central: District #
<b>DOES THE PROPERTY LIE IN THE 100-YEAR FLOOD PLAIN?</b> Yes
THIS REQUEST FALLS INTO ONE OR MORE OF THE FOLLOWING CATEGORIES:
☐ Residential ☐ Multi-Family ☐ Commercial? ☐ Industrial ☐ Special Use ☐ Other — Explain: ☐ ☐ ☐ ☐ ☐ ☐ ☐ ☐ ☐ ☐ ☐ ☐ ☐ ☐ ☐ ☐ ☐ ☐ ☐

The Family Ranch will strive to provide resources, encouragement, love, and support to families who live in (or travel to) the Branson area. We will be intentional about specifically ministering to blended families, single parent families, and families of special needs children – in addition to traditional families. This will be accomplished through a facility, loving staff, and simple opportunities that help families re-engage, bond, communicate, grow, and have fun together in a Christian environment. Our mission is to "create memories and build families that last."

The focal point will be a large, nicely finished barn that will potentially include a large gathering room, prayer room, conference rooms, small movie theater for family friendly movies, food/clothing pantry, general store, a coffee shop, and a loft area where local musicians would perform in an intimate setting. We will possibly conduct a church service in the gathering room on Saturday evenings before our barn dance.

#### Our big vision would potentially include the following:

Movies on the outside of the barn in warmer weather Old-fashioned games and outdoor activities for families

Tree houses

Hayrides

Fire pits

Weddings

Small apple orchard, blueberries, tomatoes

Pumpkin patch

Corn maze

Christmas tree lot

Fishing

Canoeing

Picnic areas

Amphitheater

Camping

Lodging in a bunkhouse, Yurts, and/or Conestoga wagons

Retreats/conferences/concerts

Pony rides/horseback riding

Hiking/devotional trails

School field trips

Farmer's market

Petting zoo

Chicken coup

Peddle karts

Restaurant

Chapel

Zipline

Large slide

Dock with boat rides to and from the Landing, etc.

Water spray zones

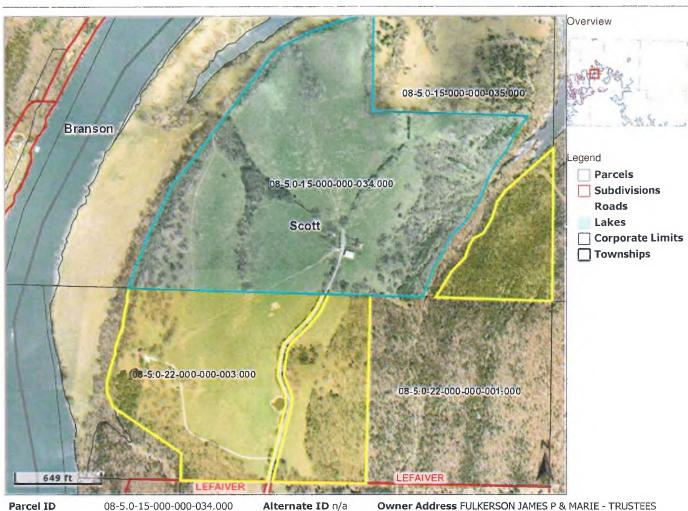
Concessions

This concept is a combination of agritourism and ministry. This property will also contain a small number of residences for key personnel.

### Taney County, MO



Date Created: 2/28/2013



Parcel ID Sec/Twp/Rng 08-5.0-15-000-000-034.000

15-23-21

Property Address 2657 SUNSET INN RD

**BRANSON** 

Class n/a

78.42 Acreage

Owner Address FULKERSON JAMES P & MARIE - TRUSTEES

2657 SUNSET INN RD BRANSON MO 65616-9766

District

4CWX

**Brief Tax Description** 

SESE4 W OF 715 MSL; NWSE4 S OF 715 MSL; SESW4 & SW

(Note: Not to be used on legal documents)

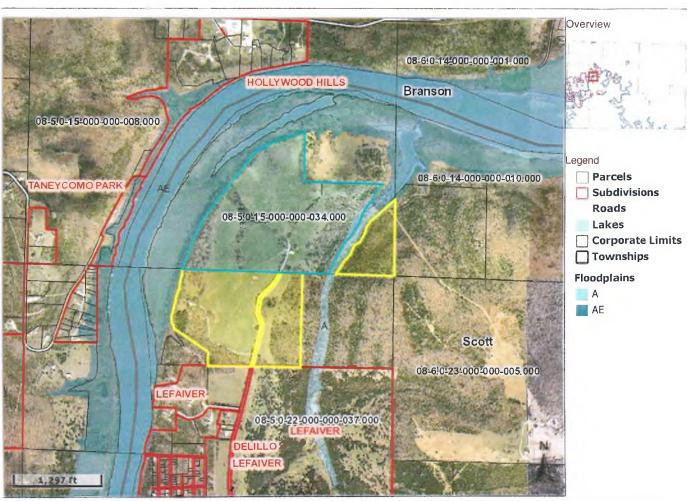
Last Data Upload: 2/28/2013 4:40:32 AM



### Taney County, MO



Date Created: 2/28/2013



Parcel ID

08-5.0-15-000-000-034.000

Sec/Twp/Rng 15-23-21

Property Address 2657 SUNSET INN RD

BRANSON

Alternate ID n/a

Class n/a

Acreage 78.42

Owner Address FULKERSON JAMES P & MARIE - TRUSTEES

2657 SUNSET INN RD BRANSON MO 65616-9766

District

4CWX

**Brief Tax Description** 

SESE4 W OF 715 MSL; NWSE4 S OF 715 MSL; SESW4 & SW

(Note: Not to be used on legal documents)

Last Data Upload: 2/28/2013 4:40:32 AM



# Sycamore Family Ranch



