

TANEY COUNTY PLANNING COMMISSION

P. O. Box 383 • Forsyth, Missouri 65653 Pho"e: 417546-7225 / 7226 • Fax: 417546-6861 website: www.taneycounty.org

MINUTES TANEY COUNTY PLANNING COMMISSION REGULAR MEETING TUESDAY, FEBRUARY 19, 2008, 7:00 P.M. ASSOCIATE CIRCUIT COURT, DIVISION II COURTROOM TANEY COUNTY COURTHOUSE

Call to Order:

Chairman Sarah Klinefelter called the meeting to order at 7:00 p.m. A quorum was established with five members present. They were: Sarah Klinefelter, Shawn Pingleton, Joey Staples, Mark Blackwell, and Jim Brawner. Staff present: Eddie Coxie, Bonita Kissee, Marla Pierce, Dan Nosalek, Keith Crawford, and Bob Paulson.

Dan Nosalek read a statement explaining the meeting procedures.

Review and Action:

Minutes. January 2008: With no additions or corrections a motion was made by Joey Staples to approve as written. Mark Blackwell seconded. The vote to approve was unanimous.

Final Votes:

Ginger, LLC: request by Anthony W. Collier to construct three additional buildings to the existing dietary supplement manufacturing facility located at 10203 Mo. East Hwy. 76. Mrs. Klinefelter clarified the request. Kevin Hampton represented the developer. Joey Staples clarified that this request was for all three phases. Mr. Hampton stated that as soon as approval is received construction will begin on phase one. There should be approXimately a year between construction of each phase according to Mr. Hampton. Shawn Pingleton made a motion to approve based upon the decision of record. Seconded by Jim Brawner. The vote to approve was unanimous.

Cross Creek Development: request by RBA Inv., LLC and GGW Inv. LLC to develop Lots C5 and C7 as commercial located off St. Hwy. 76. Mrs. Klinefelter clarified the request. The representative addressed questions. Jim Brawner made a motion to approve based upon the decision of record. Shawn Pingleton seconded. Mr. Pingleton asked that the Decision of Record state the request is retail. Mark Blackwell abstained. The vote to approve was four in favor.

Poverty Point Duplexes: request by Harry Hodges to construct a duplex condominium development for whole ownership located at Dale Ave. and Winkle.

Mrs. Klinefelter clarified the request. Jeff Hodges addressed questions from the Commission. The project is three units. Mr. Pingleton asked how much vegetation would be removed, and Mr. Hodges stated that no vegetation was planned to be removed. The garage will be next to Winkle which would buffer between the residential. With no other discussion a motion was made to approve by Shawn Pingleton with the addition of a required 30' buffer (of natural vegetation) on the east side running from north to south. Mark Blackwell seconded. The vote to approve was unanimous.

Builder's Marketplace: request by Paul Krueger to construct a warehouse for a retail and wholesale business located at Jim Perry Road. Mrs. Klinefelter clarified the request. Paul Krueger addressed questions from the Commission. Mr. Pingleton clarified five buildings are planned. The Commission advised Mr. Krueger that any addition to a building or change of use will have to come before the Commission. The fifth bUilding size will be set when the property is sold or leased and when the Division II permit is issued. Mark Blackwell made a motion to approve based upon the decision of record. Joey Staples seconded. The vote to approve was unanimous.

Moments by Pat Photography: request by Pat Lambert to operate a photography studio from her home located in Sterling Estates Building H Unit B at 189 Sterling Way. Mrs. Klinefelter clarified the difference between an in home occupation vs. a special use permit. Mr. Crawford explained the difference and why this request must be approved as an in home occupation if approved. Mrs. Klinefelter pointed out that the use would not follow the property if sold. Mr. Staples commented that he had never seen this much documentation, and that it didn't matter if this was approved or disapproved that a friendship had been lost due to the bickering between the two property owners. Mrs. Klinefelter asked Mr. Crawford to address the Commission regarding his investigation of the issue. He reported that he and Mr. Pingleton visited the site and clarified that the sand box is set up as a decorative lawn ornament. In his opinion the main floor appears to be a residence with the dining room set up for display of photographs, the basement is two rooms being used as business, and two rooms as residential. He wasn't entirely convinced that this was a full time residence. Mr. Crawford presented a spreadsheet to show the percentage of space being used as commercial which shows 37 to 49% being used as business. Mr. Brawner read what the definition of a home occupation is as stated in the Code which states not more than 1/3 of the home can be used. Mr. Crawford addressed the traffic issue and stated that there isn't enough on site parking according to the stipulations of the Code and would impede traffic flow. He also reported that the driveway is not large enough for four cars to park. He presented information given to the Planning staff by the Fire District and stated that if approval was given, fire extinguishers would have to be placed in the home and that there is not adequate access for a fire truck, and since this is a duplex, sprinklers would

to go less than 200', and that if they approve this 100', he would have the option to appeal to the Board of Adjustment. Mr. Paulson reminded that an economic hardship could be proved which the Board requires. Joey Staples seconded the motion. The vote to approve was unanimous.

Concepts:

OPV Change to Commercial: a request by Oakmont Community Improvement Assoc. to change Lots 1-8 and 33-43, Block 40 of OPV from residential use to commercial use for the purpose of expanding the facilities. The property is located off Delta Drive. This project was postponed.

Soup Shop: a request by Stan Kolar to operate a small restaurant from an existing building located at 9383 E. St. Hwy. 76. Mr. Kolar explained his plans. Mr. Coxie explained the location. Hours of operation would be 6 a.m. to 6 p.m. seven days a week. Mr. Kolar stated that he would need approximately 20 parking spaces. There will be at least two employees. This project will proceed to public hearing next month.

Mountain Country Propane, LLC: a request by SNB LLC and Bryant Landscaping Dev. LLC to operate a propane storage facility with office located at 985 E. St. Hwy. 76. Mike Yeary representing the request explained his plans and location and stated that it is beside the Lions Club bUilding. There is an existing building which would eventually be used as an office. Mr. Yeary reported that several state and federal requirements must be followed. This is the second facility applied for. This property was preViously a nursery. This project will proceed to public hearing next month.

Legendary Sunset Inn: a request by Lisa Manion to operate a nightly rental from an existing single family dwelling located at 2113 Sunset Inn Road. This project postponed.

JST Truck Terminal: a request by Swearengin Inv. LLC to operate a truck maintenance facility with 1-2 mechanics and parking lot for up to 8-10 dump trucks for minor maintenance and service work located 761 Ravenwood Way, Ridgedale. Mike Swearengin explained his plans and location. This project is off the outer road on the east side. There will be approximately two employees. He would like to have room to park six to eight trucks on the property. The property is 3.8 acres. A chain link fence is planned for the back side of the property. This project will proceed to public hearing next month.

Dawn Hollow: a request by Robert Cleveringa to develop a single family residential subdivision located off Yandell Cove Road, and MM Hwy. Mr. Cleveringa explained his plans and location of the project, he owns an acerage which is a platted subdivision, and would like to deed two parcels to his children which would create a minor subdivision requiring Planning Commission approval. Staff explained County Road Standards that would have to be met for approval. Mrs. Klinefelter asked the applicant to provide them with a survey shoWing location of additional parcels. Mr. Pingleton pointed out that if in the future the applicant wished to deed anymore property he should plan on that now. Staff will guide the applicant through the process. This property will proceed to public hearing next month.

Saltzgiver Nightly Rental: a request by Gale and Cynthia Saltzgiver to operate a nightly rental from an existing single family dwelling located at 422 lowa Colony Road. Jan Jones represented the applicants and explained the location and plans. This property is small enough that would only handle up to four people and two cars at a time. Mr. Coxie explained the requirements for this type of request. This project will proceed to public hearing next month.

Anello Townhomes: a request by Peter V. Anello to construct 13 whole ownership townhomes located at 641 Lakeshore Dr. Tom Treat representing the applicant explained the plans and location and stated that it is across the lake from Belks at Branson Landing. The existing structures will be razed. Each unit will have a two car garage on the bottom and liVing room, on the second floor and bedrooms on the third floor, with elevator. Because there is no provision in the Code for lots this small, this project will have to be condominium style development. Engineering studies have been done which showed that there is capacity within the sewage treatment plant for this project. Staff explained that a traffic study had been done. Mr. Treat stated that he would meet with Mr. Preston. This project will proceed to public hearing next month.

Dixon Storage: a request by Tri-Sons Construction to build 3 additional buildings to make a total of 110 units located at Mesilla Valley Subdivision Lot 1 off St. Hwy. 76. Eddie Wolfe represented the developer and explained this is on the west side of St. Hwy. 76 outside the city limits of Kirbyville. This project will proceed to public hearing next month.

Walkington Villas: a request by Tri-Sons Construction to construct 12 buildings to be platted as condominiums for a total of 32 units located at Walkington Road. Eddie Wolfe representing the developer explained this is iocated at the southeast of Cross Creek and it was preViously the Epps property where the office used to be. This project will proceed to public hearing next month.


Old and New Business: No discussion.

<u>Adjournment.</u>

With no other discussion a motion was made by Jim Brawner to adjourn. Seconded by Joey Staples. The vote to adjourn was unanimous. The meeting adjourned at 9:15 p.m.

APPLICATION FOR CONCEPT
DIVISION III TANEY COUNTY PLANNING COMMISSION
The Concept Application is for the use of the Planning Staff and Commission to enable us to know the nature of the planned project. The official Division III Application for permit will be filed along with everything needed to complete your file, as listed on the Division III Procedure Checklist. Division III Applications: \$100.00, Special Use Applications: \$25.00.
NAME OF PROJECT: Legendary Sunset Inn
NAME OF APPLICANT: Lisa Manisn (must be owner of record)
SIGNATURE Lia RM and DATE: (-23-08 (must be owner of record)
MAILING ADDRESS: <u>740</u> <u>Oak Bluff</u> Rd. Bransont Mo lestelle NUMBER: <u>417-335-1065</u> (cell)
NAME OF REPRESENTATIVE as a bive
- MAIUNG ADDRESS (rep.):
- TELEPHONE NUMBER (rep.):
ACCESS TO PROPERTY (street # and name): 213 Sunset (Inn Rd. Breunsen MO # of Acres (or sq. ft. of lot size): 1.26
$\frac{1}{PARCEL \# (2) = 5, 0 - 22 - 000 - 000 - 0032. ()00}{100}$
SECTION TOWNSHIP Le Faiver RANGE
PT PL 4

NAME OF SUBDIVISION (if applicable): Le faire PTP24
Lot # (if applicable) BLOCK #
WITHIN 600' FROM THIS PROPERTY IS: (check all land uses that apply)
COMMERCIAL MULTI-FAMILY RESIDENTIAL
CENTRAL TREATMENT PLANT INDIVIDUAL
PUBIC WATER SUPPLY SYSTEM:
CENTRAL COMMUNITY WELL (PRIVATE WELL
DOES THE PROPERTY IIE IN THE 100 YEAR FLOOD PLAIN?(Circle one)
THIS REQUEST FALLS INTO ONE OR MORE OF THE FOLLOWING CATEGORIES:
RESIDENTIAL MULTI-FAMILY COMMERCIAL 2 INDUSTRIAL
SPECIAL-USE OTHER
Please give a description of your proposed project including all uses: (IMPORTANT: Make this description as complete as possible as your public notice will be based on the information provided here.)
We would like to use this home
as a vacation renta (property.





TANEY COUNTY PLANNING COMMISSION P. O. Box 383 • Forsyth, Missouri 65653 Phone: 417546-7225/7226 • Fax: 417546-6861 email: gregs@co.taney.mo.us • website: www.taneycounty.org



APPLICATION FOR CONCEPT DIVISION III TANEY COUNTY PLANNING COMMISSION

The Concept Application is for the use of the Planning *Staff* and Commission to enable us to know the nature of the planned project. The official Division III Application for permit will be filed along with everything needed to complete your file, as listed on the Division III Procedure Checklist. Division III Applications: \$100.00, Special Use Applications: \$25.00.

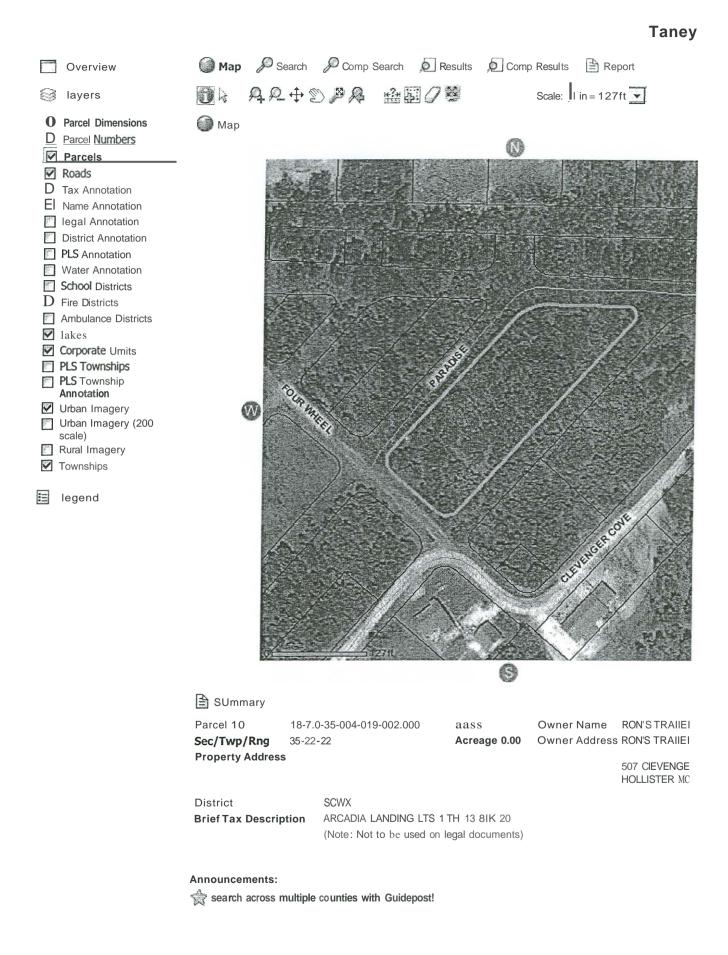
NAME OF PROJECT: ROW J STORAFE & SALES LOT
NAME OF APPUCANT: RONS TRAILERS + HANDSCHPING INC (Mustbe owner ofrecord)
SIGNATURE: Bon John DATE: 2-1-08 (Must be owner ofrecord)
MAIUNG ADDRESS: 507 CLEVENGER COVE Rd HOLHSTER, MO. 65672
TEIEPHONE NUMBER: 417 337-4958
Representative Information
NAME OF REPRESENTATIVE: RON TOLD
MAILING ADDRESS (rep.): 507 CLEVENGER COVE Bel HOLLISTER, MO, 65672
TELEPHONE NUMBER (rep.): Lf/7 337-4958

Property Information

ACCESS TO PROPERTY (street # and name): <u>CLEVENGER</u> <u>Cove</u>
Rd TO PARJISE LN
Number of Acres (or sq. ft. of lot size): 42Jood 59. FT
PARCEL #: $18 - 7.D - 35 - 004 - 019 - 002.000$ (Parcel # MUST be on permit. Example: 00-0.0-000-000-000.000. This number is on top left hand corner of property tax statement. If you have not paid taxes on property, must have name of previous owner of property.)
SECTION: <u>35</u> TOWNSHIP: <u>22</u> RANGE: <u>22</u>
NAME OF SUBDIVISION (if applicable): ARCAJIA LAND (NG-
Lot # (if applicable) $\underline{/2} \underline{J3}$ BLOCK #20
WITHIN 600' FROM THIS PROPERTY IS: (Check all land uses that apply)
Commercial 0 Multi-Family 0 Residential 0 Agricultural 0 Multi-Use 0 Municipality
SEWAGE DISPOSAL SYSTEM: o Treatment Plant 0 Individual o Central sewer: District #
WATER SUPPLY SYSTEM: O Community Well 0 Private Well O Central: District # _
DOES THE PROPERTY LIE IN THE 100-YEAR FLOOD PLAIN? 0 Yes 🕅 No
THIS REQUEST FALLS INTO ONE OR MORE OF THE FOLLOWING CATEGORIES:
o Residential O Multi-Family X Commercial O Industrial o Special Use o Other - Explain: _

Anyproposed project that does not have **a** posted 911 address must be identified with **a survey** flag at the proposed access to the property. Failure to post the survey flag will result in **a** delay of the Public Hearing. Please give **a** description of your proposed project including all uses: (IMPORTANT: Make this description as complete as possible as your public notice will be based on the information provided here.)

TO STORE	BOAT PON	TOON & WTIL	174
TRAILERS NEW E	wed.	STORAGE OF	FRAMES
& EQUIPMENT N	EELED TO	OPERATE	THE
OWER FLOW OF	THAILER B	NSINESS. N	VO
STURTURE	DE BUILT	ON PROPE	RTY,





Rons Storage & Sales Lot





T ANEY COUNTY PLANNING COMMISSION P. O. Box 383 • Forsyth, Missouri 65653 Phone: 417546-7225/7226 • Fax: 417546-6861 Clunil:grcqs@co.taney.mo.us • website:www.taneycounty.org

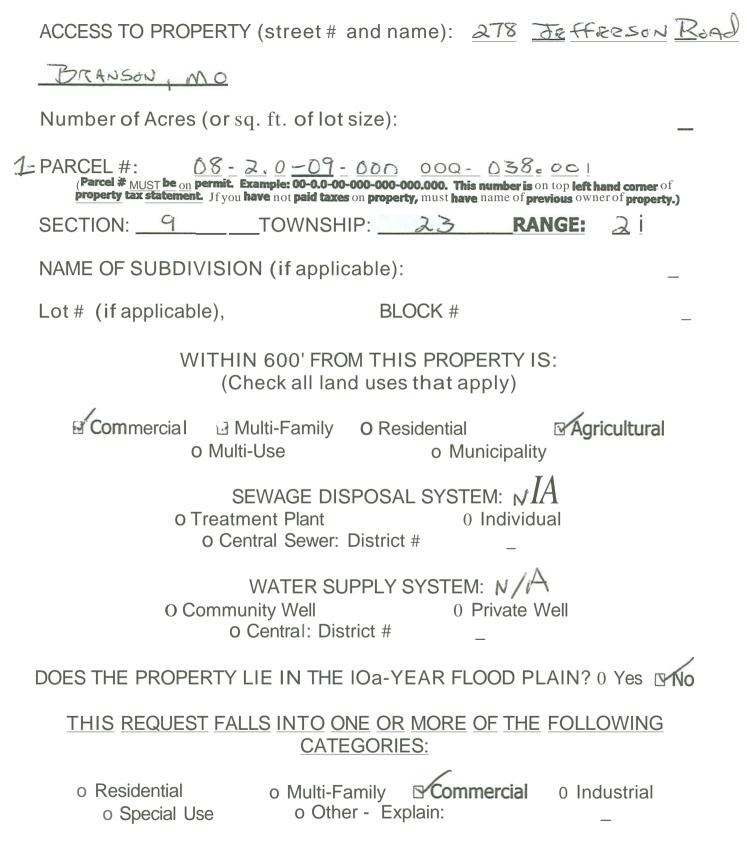
08-20

APPLICATION FOR CONCEPT DIVISION III TANEY COUNTY PLANNING COMMISSION

The Concept Application is for the use of the Planning Staff and Commission to enable us to know the nature of the planned project. The official Division III Application for permit will be filed along with everything needed to complete your file, as listed on the Division III Procedure Checklist. Division III Applications: \$100.00, Special Use Applications: \$25.00.

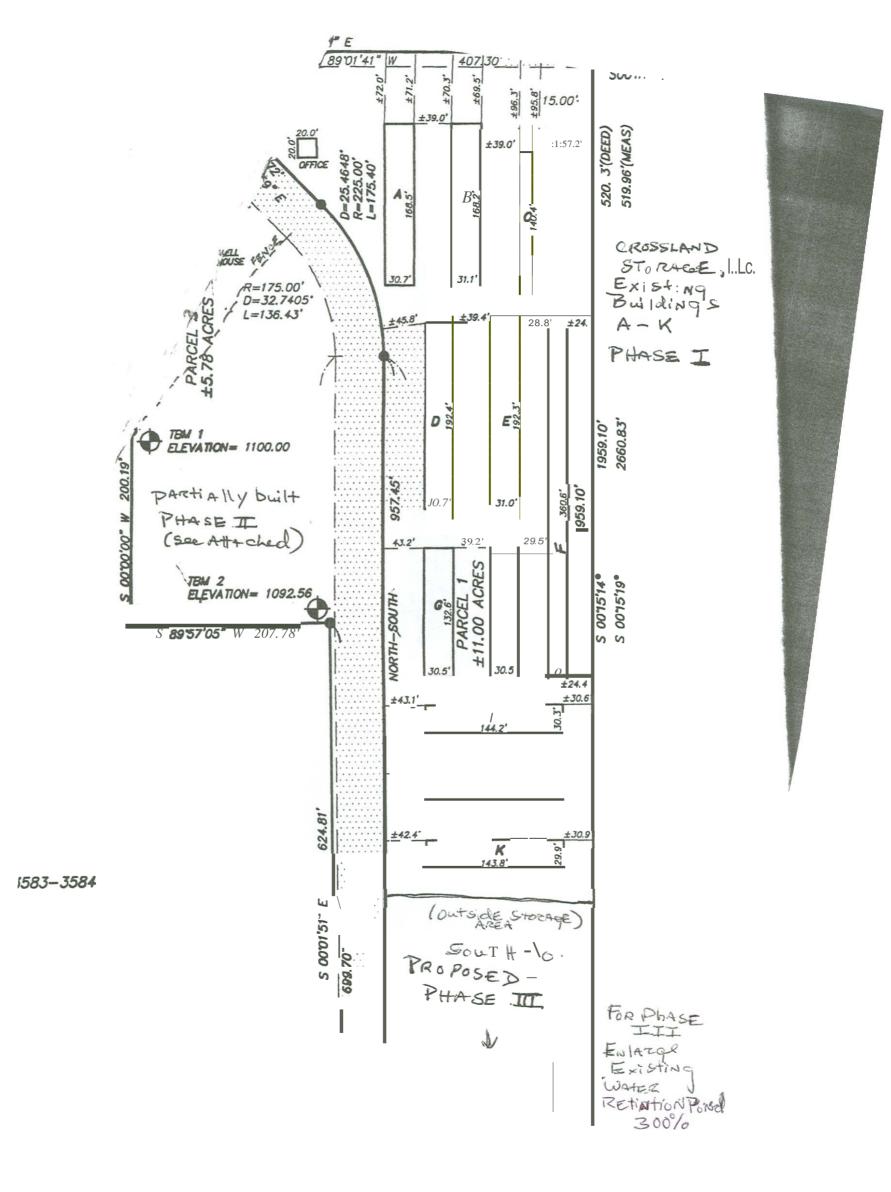
CROSSLAND STORAGE, LLC NAME OF PROJECT: NAME OF APPLICANT: Jim Schmi (Must be owner of record) DATE: 2 - 22 - 08 SIGNATURE: (Must be owner of record) SEFFERSON ROAD, BRANSON, MO 65616 21 CEDAR Hills ROAD OZARKMO 65721 MAILING ADDRESS: 417-485-3725 (Home) 417-239-1372 (Storag **TELEPHONE NUMBER: Representative Information** dim Schmig NAME OF REPRESENTATIVE: 421 CE dAR Hills ROAD: 0 ZARK MO 6572 } MAILING ADDRESS (rep.): TELEPHONE NUMBER (rep.): 417-485-37-5

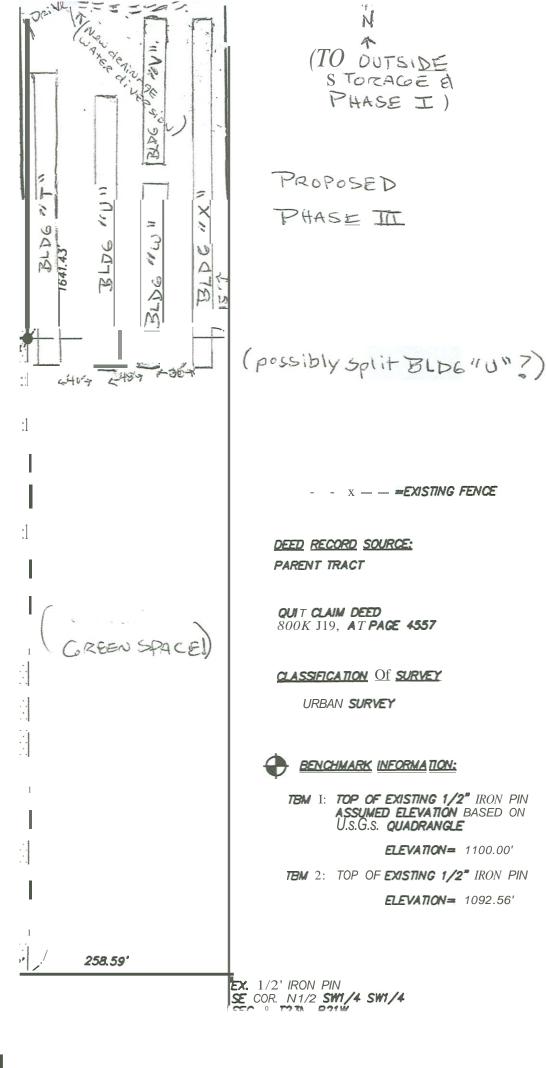
Property Information



Anyproposed project that does not have a posted **911** address must be identified with a surVey flag at the **proposed** access to the property. Failure to post the survey flag will result in a delay of the Public Hearing. Please give a description of your proposed project including all uses: rrMPORTANT: Make this description as complete as possible as your public notice will be based on the information provided here.)

Construct AdditionAl Storage UNITS ON AdjACENT
5.5% ACRES to total 11 Acres millus the
AdEquATE GREEN SPACE AND INATER
RETENTION AlREADY IN PLACE REQUEST
PERMITS FOR AN AdditIONAL 105 UNITS.





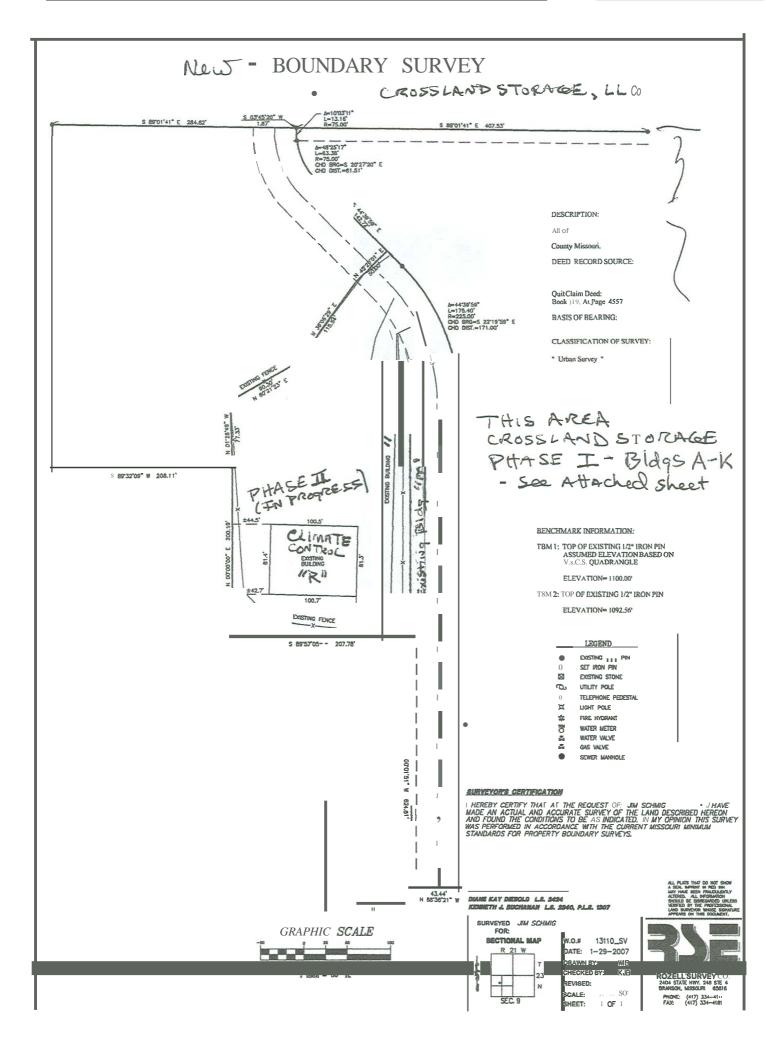
THE SWI/4, A DISTANCE OF TOTAL OF DISTANCE OF 181.77 FEET TO AN DE 2190, ON THE EAST RIGHT-OF-WAY NEW POINT OF BEGINNING THENC 129.08 FEET TO AN EXISTING 1/2 PROPERTY DESCRIBED IN THE DEED I AND 3584 OF THE RECORDS OF DAME S 00'08'59" E, A DISTANCE OF 200. PIN; THENCE N 89'57'28" E. A D EXISTING 1/2" IRON PIN MANUN DESCRIBED IN BOOK 358, AT PAN S 00'01'51" E. A DISTA LINE OF THE NI/2 OF ALONG THE MORTH L DISTANCE OF 11.30 FEET A 07 TEP 38.228 OF THE SWI/4; THENCE W BUSEAU N1/2 OF THE SWI/4 OF THE SWI/4 POINT ON THE EAST RIGHT-OF-THE EAST RIGHT-OF-WAY LIVE OF A THENCE N 1012'55" W, A DISTANCE RIGHT-OF-WAY MARKER AT/OR NEA THENCE N 00'02'17" E. A DISTANCE PIN MARKING STATION 405+00 AND N 1075'15" W, A DISTANCE OF 155.7 BEGINNING; CONTAINING 13.54 ACRES ALL EASEMENTS AND RESTRICTIONS

DESCRIPTION PARCEL 3:

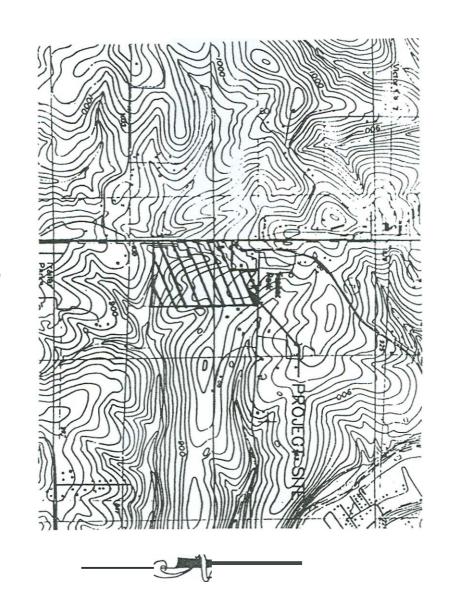
A TRACT OF LAND SITUATED IN THE TOWNSHIP 23 NORTH, RANGE 21 ME. MORE PARTICULARLY DESCR " AS CORNER OF THE NW1/4 OF THE SYN EAST LINE OF THE NW1/4 OF THE SYN POINT ON THE SOUTH NORTH ROAD F-10; THENCE N COM LINE OF JEFFERSON MONS POINT OF BEGINNING THENCE SOUTHERLY ALONG A 7 FEET (SAID CURVE HAVING S 44'39'59" E, A DISTANCE A THE ALONG A 25.4648 DEGREE CURIE HAVING A RADIUS OF 223.00 FEET FEET TO A ON THE SOUTH LINE OF N 88'36'21" W, ALONG THE SOUTH L DISTANCE OF 54.64 FEET; THENCE 699.70 FEET; THENCE S 853700 THENCE NORTH, A DISTANCE. DISTANCE OF 208.11 FEET; MENCE OF 400. 10 FEET TO A POINT ON IN JEFFERSON ROAD; THENCE S 8901 WAY LINE OF JEFFERSON ROAD, AC POINT OF BEGINNING; CONTAINING S. SUBJECT TO THE SEWER AND WATER OTHER EASEMENTS AND RESTRICTION

DESCRIPTION SEWER AND METER A.


A STRIP OF LAND LYING ONER AND THE NWI/4 OF THE STR/4 AND TH SECTION 9, TOWNSHP 33 MORTH, A MISSOURI, BEING MORE PARTICULAR AT THE NORTHEAST COMER OF TH S 0015'14" IN ALONG THE CAST LA DISTANCE OF 37.45 PEET TO A POIN JEFFERSON ROAD (FORMERLY COUNT BEGINNING: THENCE CONTINUING S O OF THE NWI/4 OF THE SWI/4, A D N 89'01'41" W, PARALLEL WITH THE



E HWY 248 SUITE 4 NSON, MO 65616 1 (417) 334-4181 (FAX)



VC NITY MAP



Crossland Storage

APPLICATION FOR CONCEPT

08-21

DIVISION III TAKEY CONNEY PLANNING COMMISSION

The Concept Application is for the use of the Planning Staff and Commission to enable us to know the nature of the planned project. The official Division III Application for permit will be filed along with everything needed to complete your file, as listed on the Division III Procedure Checklist. Division III Applications: \$100.00, Special Use Applications: \$25.00.

PROJECT: Verizon Wireless SSL Tower

APPLICANT: Buddy Dean Roberts

MAILING ADDRESS: 141 Main Street, Forsyth, MO 65653

TELEPHONE MUMBER: 417-546-5612

NAME OF REPRESENTATIVE:

2-27-0

DATE

MAILING ADDRESS (ma): Arleta Davidson

TELEPHONE NUMBER (rep.): 14973 CR 1023, St James, MO 66559

ACCESS TO PROPERTY (STREET # and name): 600 Coy Blud, Forsyth, MO

PARCEL # 04-8.0-33-002-003-006,000

SECTION: TOMMSHIP 2 PANCE

Reard 2-27-08

⁽must be <u>owner of record)</u>

NAME OF SUBDRYISION (If applicable): RICENT i at # (if waterstee) In WITHIN GIV FROM THIS PROPERTY IS: (check all least uses that annly) COMMERCIPAL THE TE-FAMILY RESEWANTIAD AGRICULTURAL MALTE ASE MUMICIPALITY TYPE OF SEWAGE DISPOSAL SYSTEM: NONE TRACTING AND CENTRAL TREATMENT PLANT PLEIN WATER SLEPPLY SYSTEM: NONE CENTRAL COMPRESSIV WELL PRIVATE WELL DOES THE PROPERTY LEE IN THE 1000 YEAR FLOOD PLAIN/YCard . me) YES NOX THIS RECIPCT FULLS INTO ONE OR MORE OF THE FOLLOWING CATEGORIES: 她並打手來她过了 (MARKER TAI) RESIDENTIAL INTRACTORIAL SPECTAL-LISE OTHER


Please give a description of your proposed project in luding all uses: (IMPOXIANT: If the this description as complete as possible as you / public notice will be based on the information provided here.)

Verizon Wireless proposes to expand its network. From Highway 65 along Huway 11.,0 through Eorsyth branching off on 176 to Rockaway Beach and 76 to Taneyville and Branson connecting existing networks. The majority of this expansion will be on existing towers. To meet the coverage needs of the City of Forsyth, Verizon Wireless and the County services located there, proposes to rease a loo'x loo' ground space from Mr Robertsat 600 Coy Blud. Verizon will erect a 250' SSL tower for the purpose of mounting terecommunications antenna. There will be a To'x To' fenced area at the base of the tower with a 12'x 30' pre-fab shelter to hoose all of the equipment.

Taney County, MO



Date Created: 12flf2007 Map Scale: 1in=157ft



04-8.0-33-002-003-006.000 Parcel 10 Sec/Twp/Rng 33-2+20 Property Address

Cass Acreage 0.00

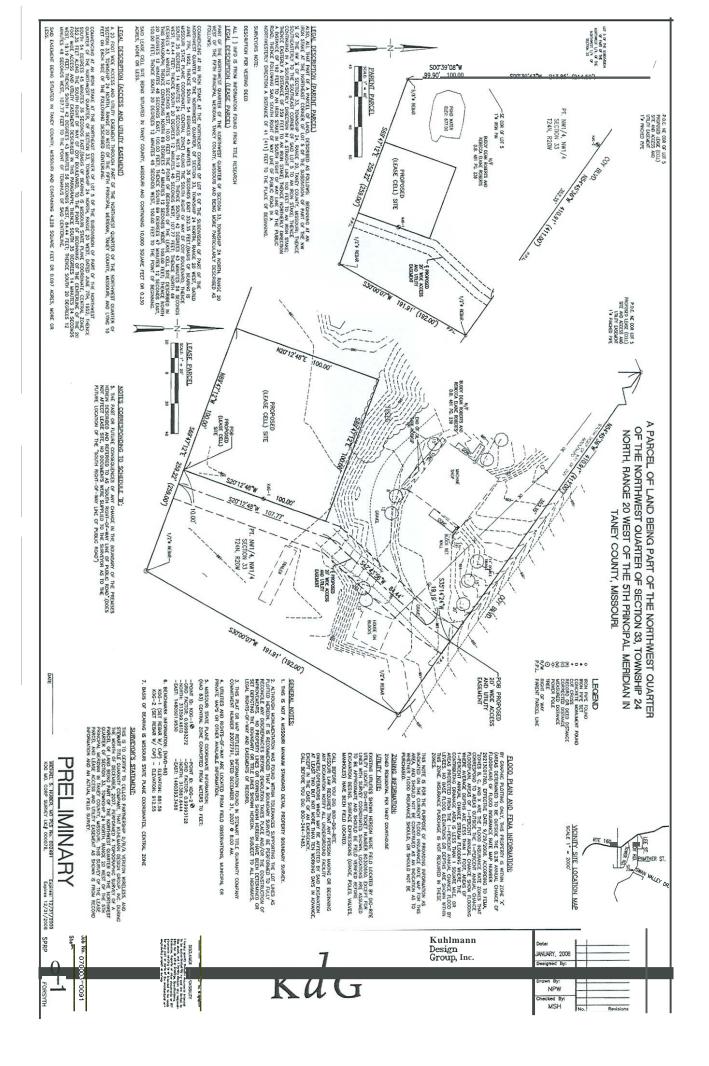
ROBERTS BUDDY DEAN Owner Name Owner Address ROBERT5 BUDDY DEAN PO IIOX621 FORSYTH MO 65653-0621

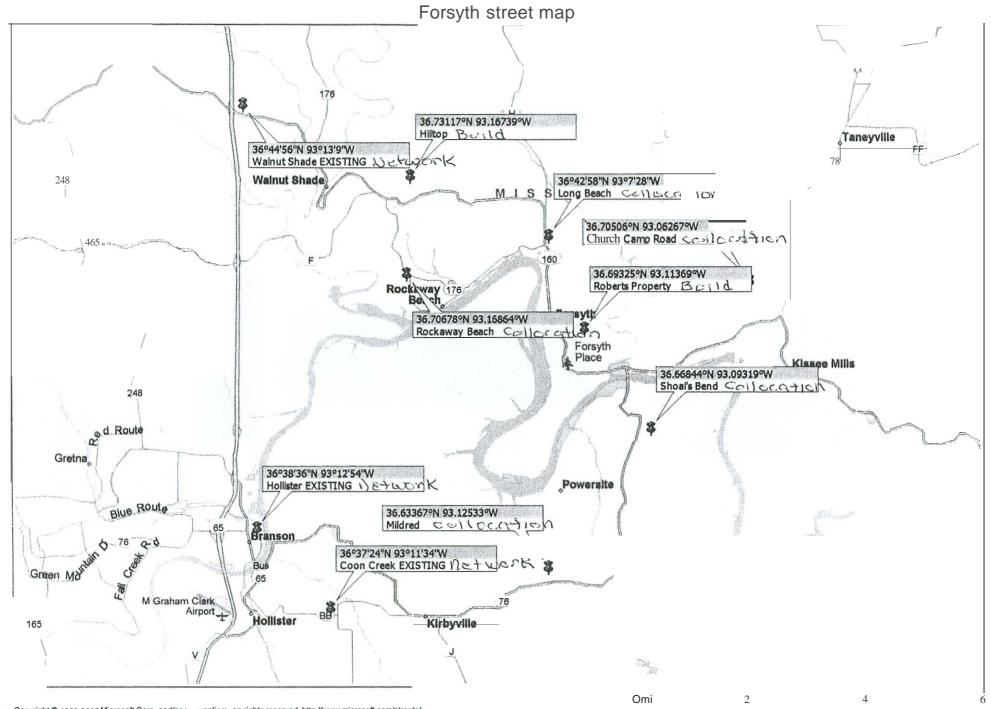
District Brief Tax Description 3CCX GIDEON, J R & JESSIE MIT 6 OF THE NW4 NW4 (Note: Not to be used on legal documents)

Last Data Upload: 12/7/2007 6:21:47 AM

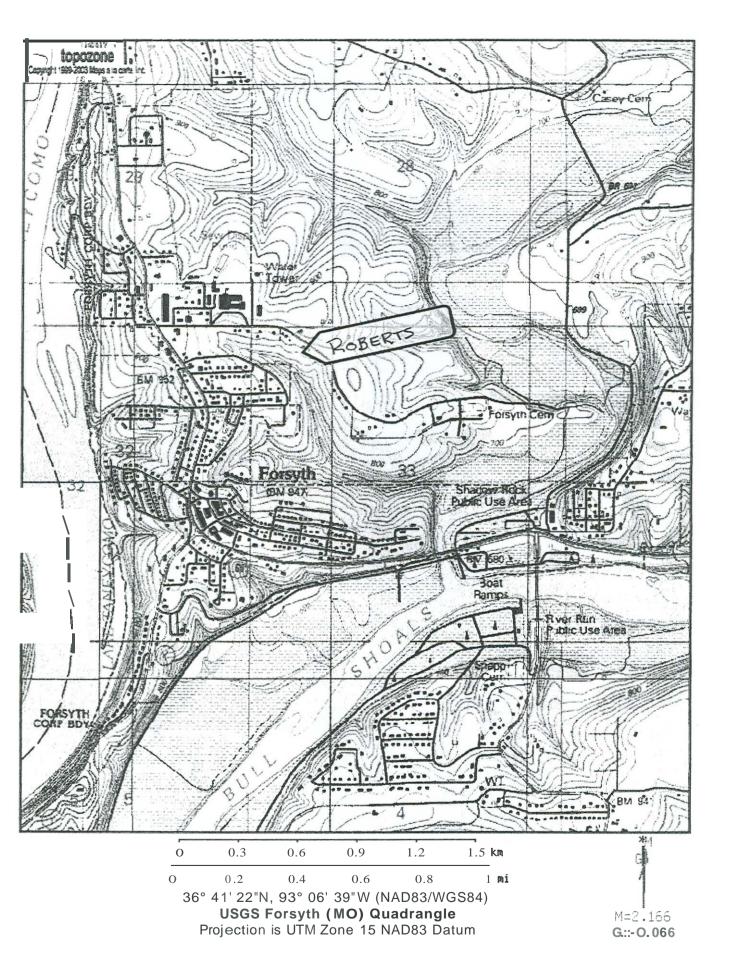


developed by The Schneider Corporation Schneider www.schneidercorp.com



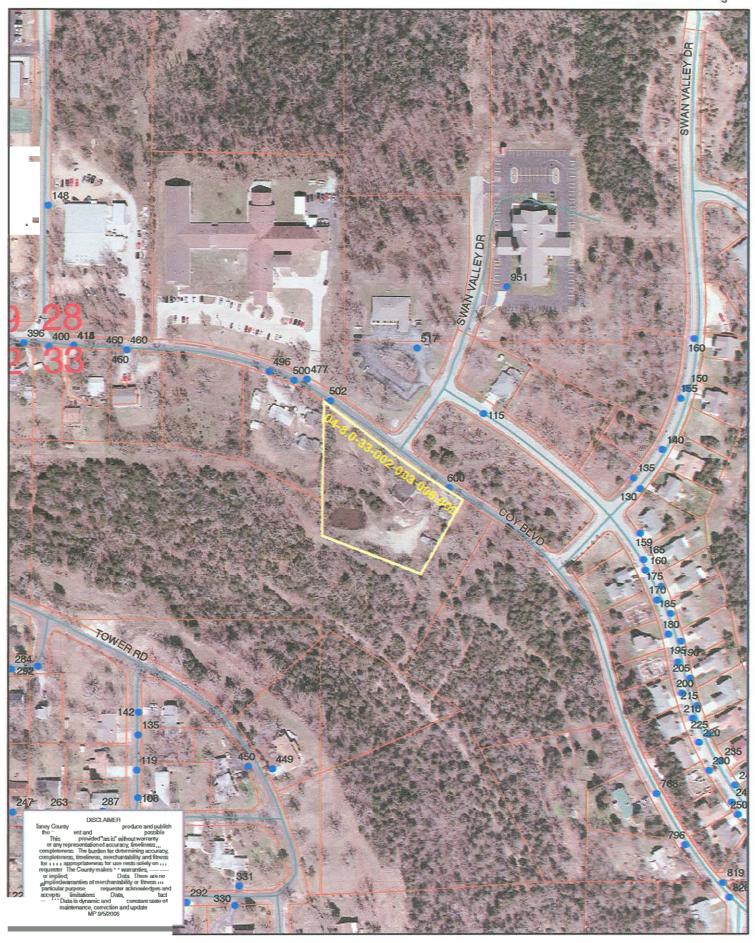


Copyright @ 1988-2005 Microsoft Corp. and/or It-ouppliers. All rights reserved. http://www.microsoft.com/streets/ @ 2004 NAVTEQ. All rights r.served. Thil data Includes information laken with permission from Can.d). n authorities 0 Her Majesty the Quaen in Right of Caned. @ Copyright 2004 by TeleAtlas North America, Inc. All right. ral. rved.





Verizon Wireless SSL Tower



08-22

APPLICATION FOR CONCEPT DIVISION III TANEY COUNTY PLANNING COMMISSION

The Concept Application is for the use of the Planning Staff and Commission to enable us to know the nature of the planned project. The official Division III Application for permit will be filed along with everything needed to complete your file, as listed on the Division III Procedure Checklist. Division III Applications: \$100.00, Special Use Applications: \$25.00.

NAME OF
PROJECT: Bee Creek Multi-Use Complex

NAME OF APPLICANT:

Missouri Partners, Inc.

SIGNATURE DATE: 02-25-08

(must be owner of record)

(*must be owner ofrecOld*)

MAILING ADDRESS: <u>800</u> State Highway 248, Bldg III, Branson, MO <u>65616</u>

 TELEPHONE

 NUMBER:
 (417) 336-8798

NAME OF REPRESENTATIVE: Wolfe Surveying

MAILING ADDRESS (rep.): 800 State Highway 248, Bldg IV, Ste D, Branson, MO 65616

TELEPHONE_NUMBER (rep.): (417) 334-8820

ACCESS TO PROPERTY street # and name : Bee Creek Road

of Acres or s . ft. of lot size: 58 +/-

PARCEL # 08-5.0-21-000-002-012.000, 08-5.0-21-000-002-006.000. 08-5.0-21-000-002-006.001

SECTION: 21 TOWNSHIP: 23N RANGE: 21W

NAME OF SUBDMSION (if apPlicable): NA
Lot # (if applicable) NA BLOCK #
WITHIN 600' FROM THIS PROPERTY IS: (check all land uses that apply)
COMMERCIAL X MULTI-FAMILY X RESIDENTIAL X
AGRICULTURAL X MULTI-USEMUNICIPALITYX
TYPE OF SEWAGE DISPOSAL SYSTEM:
CENTRAL X TREATMENT_PLANT INDIVIDUAL
PUBLIC WATER SUPPLY SYSTEM:
CENTRAL X COMMUNITY WELL PRIVATE WELL
DOES THE PROPERTY LIE IN THE 100 YEAR FLOOD PLAIN?(Circie one)
THIS REQUEST FALLS INTO ONE OR MORE OF THE FOLLOWING CATEGORIES:
- RESIDENTIALMULTI-FAMILY_XCOMMERCIALXINDUSTRIAL
SPECIAL-USE OTHER
Please give a description of your I>roposed project induding all uses: (IMPORTANT: Make this description as complete as possible as your public notice will be based on the information prOVided here.)
Proposed multi-use residential/commercial office complex consisting of, but not limited
to, 5 two-story and 6 three-story apartment buildings with a total of 224 units and 452
parking spaces, 54 two-story townhome buildings with a total of 216 units and 432
parking spaces, 6 commercial office buildings at 8,000 SF each and 160 parking spaces,

dictates acreages and numbers for each use.



Bee Creek Multi-Use Complex



08-23

APPLICATION FOR CONCEPT DIVISION III TANEY COUNTY PLANNING COMMISSION

The Concept Application is for the use of the Planning Staff and Commission to enable us to know the nature of the planned project. The official Division III Application for permit will be filed along with everything needed to complete your file, as listed on the Division III Procedure Checklist. Division III Applications: \$100.00, Spedal Use Applications: \$25.00.

NAME OF PROJECT: <u>Highway 65</u> Multi-Use Complex at Emory Creek Ranch

NAME OF APPLICANT: Emory Creek Ranch, LLC

 \bigcirc (must be owner of record)

<u>le</u> -SIGNATURE The in Marcho DATE: 02-25-08

(mustbe owner ofrecord)

MAILING ADDRESS: <u>800 State Highway 248, Bldg III, Branson, MO</u> 65616

 TELEPHONE

 NUMBER:
 (417) 336-8798

NAME OF REPRESENTATIVE: Wolfe Surveying

MAILING ADDRESS (rep.): 800 State Highway 248, Bldg IV, Ste D, Branson, MO 65616

TELEPHONE NUIVIBER (reD.): (417) 334-8820

ACCESS TO) PROPERTY	'street # and na	me : A	dair Road . <u>Ast punique to</u>
				or . ft. of lot size : 25 +/- 9.0-32-000-000-009,000
			2 05-	9.0-32-000-000-009,000
PARCEL #	08-3.0-05-00	0-000-043.000	05-	9.0-32-000-000-010.000
_			05-4	9.0-32-{}{000-004,000
SECTION.	05	TOWNSHIP	23N	RANGE: 21W

NAME OF SUBDNISION (if applicable) NA Lot # (if applicable) NA BLOCK # WITHIN 600' FROM THIS PROPER1Y IS: (check all land uses that apply) COMF"1ERCIAL X MULTI-FAMILY RESIDENTIAL X AGRICULTURAL X r'IULTI-USE MUNICIPALI1Y 1YPE OF SEWAGE DISPOSAL SYSTEM: CENTRAL TREATMENT PLANT X INDNIDUAL PUBLIC WATER SUPPLY SYSTEM: CENTRAL X COMMUNITY WELL PRIVATE WELL DOES THE PROPER1Y LIE IN THE 100 YEAR FLOOD PLAIN?(Circie one) YES NO X THIS REQUEST FALLS INTO ONE OR MORE OF THE FOLLOWING CATEGORIES: RESIDENTIAL MULTI-FAMILY X COMMERCIAL X INDUSTRIAL SPECIAL-LISE OTHER Please give a description of your proposed project induding all uses: (IMPORTANT: Make this description as complete as possible as your public notice will be based on the information proVided here.) Proposed multi-use residentia1/retail/all-purpose entertainment complex consisting of, but not limited to, multi-family use, 4-story condo buildings, cabins, hoteillodging,

indoor/outdoor water park, retail shops, food establishments, large box specialty retail & other service industry uses, offices, etc. along with a 7,500 seat all-purpose open-air arena to be used for, but not limited to, rodeo events, sporting events including racing events, concerts, festivals, etc. The site plan dictates acreages and numbers for each use.



Hwy 65 Multi-Use Complex at Emory Creek

