

TANEY COUNTY PLANNING COMMISSION P. O. Box 383 • Forsyth, Missouri 65653 Phone: 417 546-7225 / 7226 • Fax: 417 546-6861 website: www.taneycounty.org

## AGENDA TANEY COUNTY PLANNING COMMISSION REGULAR MEETING MONDAY, AUGUST 21, 2017 6:00 P.M. COUNTY COMMISSION HEARING ROOM TANEY COUNTY COURTHOUSE

#### Call to Order:

Establishment of Quorum Explanation of Meeting Procedures

#### **Review and Action:**

2017 May and June Minutes

#### Final Vote:

| #17-27 | Granny's K9 Clip Joint      |
|--------|-----------------------------|
| #17-28 | Misty Mountain Dog Grooming |
| #17-29 | Kings Ridge                 |

### Concepts:

| #1 <b>7-23</b>  | Bender Retirement Home         |
|-----------------|--------------------------------|
| #17-30          | 1345 Oakwood Dr Nightly Rental |
| #1 <b>7-31</b>  | Parksley Lane Nightly Rentals  |
| #17-32          | 177 Kings Way Nightly Rental   |
| #1 <b>7-3</b> 3 | Cox Vacation Rental            |
| #17-34          | Iowa Colony Vacation Rental    |

#### Old and New Business:

#### <u>Adjournment</u>

Copies of this notice may be obtained by contacting the Planning Office at the above address and phone number.

Posted:08/08/2017By: MPTime:10:00 amPosted At: David St. entrance to the Taney County Courthouse bulletin board, outside the County Commission meeting room<br/>and the Planning and Zoning office.



TANEY COUNTY PLANNING COMMISSION

P. O. Box 383 • Forsyth, Missouri 65653 Phone: 417 546-7225 / 7226 • Fax: 417 546-6861 website: www.taneycounty.org

### MINUTES TANEY COUNTY PLANNING COMMISSION PUBLIC HEARING TUESDAY, MAY 9, 2017, 6:00 P.M. COUNTY COMMISSION HEARING ROOM TANEY COUNTY COURTHOUSE

### Call to Order:

Vice-Chairman Dave Stewart called the meeting to order at 6:00 p.m. A quorum was established with 5 members present. They were: Dave Stewart, Doug Faubion, Rick Caudill, Randy Haes, Howard Kitchen, and George Cramer. Staff present: Scott Starrett and Bonita Kissee-Soutee.

Mr. Starrett read a statement outlining the procedures for the meeting and presented the exhibits.

### Public Hearings:

Reece Nightly Rental; a request by Michael Reece to construct and operate a nightly rental business on property located at the corner of Majestic and Lenhart Roads. Mr. Starrett read the staff report and presented location maps and pictures of the property. Mr. Reece contacted staff before the meeting that this would be on a different lot than first planned. Plans are to build a five bedroom single family dwelling. Robert Johnston who lives in Friendly Hills Subdivision represented the other property owners who were opposed to the request. He pointed out another residence that is operating a nightly rental that is not permitted in the same neighborhood. Mr. Reece referred to the letter provided to the Planning Commission in favor of the request by a property owner who owns 11 lots. Marc Rys who also lives in the neighborhood spoke about concerns he has regarding noise, slopes, snow removal, traffic, type of people renting, and compatibility. There was no other discussion. This project will proceed to final vote next week.

180 Legends Circle Nightly Rental; a request by Adam Donyes to operate a nightly rental from a single family dwelling located at 180 Legends Circle. Mr. Starrett read the staff report and presented pictures and maps of the site. Adam Martin representing the applicant represented Mr. Donyes. Mr. Martin is a nightly rental owner himself. Mr. Donyes plans to have two additional parking spaces. He presented additional information. Karen Murphy spoke in opposition to the request and stated concerns regarding covenants and restrictions, parking, type of people renting, property values, and compatibility. Beth Hammond representing the applicant pointed out two letters in favor of the request. Mr. Haes discussed the additional parking planned for the back of the property, and drainage into the roadway. Mr. Haes asked for a drawing depicting the drainage plans and the location of the pins. The owner requested a meeting with the Road and Bridge Administrator before the meeting next week. With no other discussion this project will proceed to final vote next week.

Shabby Chic & Junktique; a request by Donna Tanka to operate a flea market from an existing building located at 22068 US Hwy. 160 Kissee Mills. Mr. Starrett read the staff report and presented pictures and location maps of the site. Ms. Tanka was present. No one from the public signed up to speak. This request will proceed to final vote next week.

The M Nightly Rental; a request by Jerilyn Munshi of JHM Properties to operate a nightly rental from an existing single family dwelling located at 955 Emory Creek Blvd. Mr. Starrett read the staff report and presented location maps and pictures of the site. Mrs. Munshi was present to address questions from the Planning Commission. There is 57.9 acres with this property and it is at the end of Emory Creek Subdivision. Bradley Salemie who lives in the neighborhood spoke in opposition of the request, stated concerns regarding, traffic, signage, compatibility, type of people renting, traffic and noise. Mrs. Munshi addressed the concerns. She will handle the business herself, and this is the only nightly rental she will have. Discussion followed regarding how many people were notified. This project will proceed to final vote next week.

136 Monte Cristo Drive Nightly Rental; a request by Timothy Watson to operate a nightly rental from an existing single family dwelling located at 136 Monte Cristo Drive. No representative was present. Mr. Cramer made a motion to postpone. Seconded by Mr. Faubion. The vote to postpone was unanimous.

110 N. Tuscany Drive Nightly Rental; a request to operate a nightly rental business from an existing single family dwelling located at 110 N. Tuscany Drive. No representative was present. Mr. Cramer made a motion to postpone. Seconded by Mr. Faubion. The vote to postpone was unanimous.

Bristol Road Vacation Rental; a request by Rachel Dunlap to operate a nightly rental business from an existing single family dwelling located at 417 Bristol Road. Mr. Starrett read the staff report and presented pictures and location maps of the site. Ms. Dunlap was present, and explained what she will charge for rent and that she is wanting to supplement her income. Jeff Bressler who lives in the neighborhood spoke in opposition of the request. His concerns were; setting precedence, traffic, and property values. Steve Hughes who lives in the neighborhood stated that he bought there because it was away from any commercial uses. He was also concerned about; types of people being rented to, and incompatibility to the surrounding area. Ms. Dunlap addressed the concerns by stating there will not be any traffic passing by the other homes, that she would be careful about who she will rent to. Mr. Caudill asked if she knew the cost of compliance with the fire department. She did not and Mr. Caudill suggested she get in touch with them. This request will proceed to final vote next week. 226 Stoney Pointe Drive Nightly Rental; a request by Gary Billingsley to operate a nightly rental business from an existing single family dwelling located at 226 Stoney Pointe Drive. Mr. Starrett read the staff report and presented pictures and location maps of the site. Marie Powers was present representing Mr. Billingsley and addressed some of the concerns of people who oppose nightly rentals. Karen Murphy who lives in the subdivision spoke in opposition of the request and pointed out some information from Mr. Billingsley in the form of a letter. Neil Murphy who also lives in the neighborhood expressed concerns regarding the compatibility of the use to the surrounding neighborhood. Paul Frampton another neighbor was concerned with traffic, type of people rented to, and compatibility. Donna Evitt who lives in the neighborhood was concerned with compatibility, and property values. Mrs. Powers addressed the concerns and stated that the rentals are visited by the representatives on a regular basis. This project will proceed to public hearing next week.

Lee's Secret Garden Vacation Rental; a request by Dean Donat to operate a nightly rental business from an existing single family dwelling located at 392 Blackwell Ferry Road. Mr. Starrett read the staff report and presented location maps and pictures of the site. Mr. Donat was present. Mr. Caudill discussed the mobile home to the south and how it was accessed. Three people who did not sign up to speak were opposed to the use. Mr. Donat addressed the concerns. Mr. Caudill pointed out that there is a privacy fence all the way around the property. This project will proceed to final vote next week.

#### Old and New Business:

Mr. Stewart asked for a report on the meeting with staff and county commission regarding the new code. Mr. Starrett stated that there had been one meeting, but the others were canceled because of the flooding situation.

Mr. Caudill asked if anything had been done regarding nightly rental at the state level. Further discussion followed regarding enforcement of nightly rentals.

#### Adjournment:

With no other business on the May 9, 2017 agenda the meeting adjourned at 7:55 p.m.



TANEY COUNTY PLANNING COMMISSION P. O. Box 383 • Forsyth, Missouri 65653 Phone: 417 546-7225 / 7226 • Fax: 417 546-6861 website: www.taneycounty.org

### MINUTES TANEY COUNTY PLANNING COMMISSION REGULAR MEETING MONDAY, MAY 15, 2017, 6:00 P.M. COUNTY COMMISSION HEARING ROOM TANEY COUNTY COURTHOUSE

Call to Order:

Vice-Chairman Dave Stewart called the meeting to order at 6:00 p.m. A quorum was established with five Planning Commissioners present. They were; Dave Stewart, Rick Caudill, Doug Faubion, Howard Kitchen, and Randy Haes. Staff present: Scott Starrett and Bonita Kissee-Soutee.

Mr. Starrett read a statement outlining the procedures for the meeting and presented the exhibits.

#### **Review and Action:**

Minutes, April 2017; with no additions or corrections a motion was made by Mr. Caudill to approve the minutes as written. Seconded by Mr. Kitchen. The vote to approve the minutes was unanimous.

#### Final Votes:

Reece Nightly Rental; request by Robert Woolston to construct a single family dwelling for a vacation home with the option of using it as a nightly rental at the corner of Majestic and Lenhart Roads. Mr. Starrett clarified the request. Mr. Reece was present. Mr. Haes asked if Mr. Reece owned the lot. With no other discussion a motion was made by Mr. Caudill to deny based upon incompatibility to the surrounding area. Seconded by Mr. Haes. The vote to deny was unanimous. Discussion followed regarding the reason for denial.

180 Legends Circle Nightly Rental; request by Adam Donyes to operate a nightly rental business on property located at Branson Creek Development. Mr. Starrett clarified the request. Mr. Donyes was present. Mr. Haes asked how many bedrooms were in the structure. Mr. Caudill also discussed parking and the availability of room to park a boat, and using the site as a retreat. Mr. Kitchen discussed parking and number of bedrooms. Mr. Faubion discussed restrictions and parking. Mr. Stewart also discussed parking. With no other discussion a motion was made by Mr. Kitchen to approve based upon the decision of record addressing parking. Seconded by Mr. Caudill. The vote was three in favor and one opposing with the Chairman not voting.

Shabby Chic & Junktique; request by Donna Tanka to operate a flea market on property located at 22068 US Hwy. 160. Mr. Starrett clarified the request. Ms. Tanka was present. Parking spaces have been added and a tree removed. With no other discussion a motion was made by Mr. Haes to approve based upon the decision of record. Seconded by Mr. Faubion. The vote to approve was unanimous.

The M Nightly Rental; request by Jerilyn Munshi to operate a nightly rental business on property located at 955 Emory Creek Blvd. Mr. Starrett clarified the request. With no discussion a motion was made by Mr. Faubion to approve based upon the decision of record. Seconded by Mr. Haes. The vote to approve was three in favor and one against with the Chairman not voting.

136 Monte Cristo Nightly Rental; request by Timothy Watson to operate a nightly rental from property located at Branson Creek Development. Postponed.

110 N. Tuscany Drive Nightly Rental; request by Timothy Watson to operate a nightly rental from property located at Branson Creek Development. Postponed.

Bristol Road Vacation Rental; request by Rachel Dunlap to operate a nightly rental business from property located at 417 Bristol Road. Mr. Starrett clarified the request. Ms. Dunlap was present. Mr. Stewart pointed out a previous business in the immediate vicinity. Mr. Haes discussed a road easement to the four lots. Discussion followed regarding compatibility. After discussion a motion was made by Mr. Caudill to approve based upon the decision of record. With no second the motion died for lack of second. Discussion followed regarding compatibility. The project failed to receive approval. Mr. Starrett explained the appeal procedure.

226 Stoney Pointe Dr. Nightly Rental; request by Gary Billingsley to operate a nightly rental business from property located at Branson Creek Development. Mr. Starrett clarified the request. Ms. Powers was present to represent the applicant. Mr. Faubion asked if there were any other nightly rentals in the vicinity. Mr. Starrett clarified that there were. With no other discussion a motion was made by Mr. Haes based upon the decision of record. Seconded by Mr. Caudill. The vote to approve was two in favor and two against the Chairman voted nay. The motion failed.

Lee's Secret Garden; request by Dean and Janice Donat to operate a nightly rental from property located at 392 Blackwell Ferry Road. Mr. Starrett clarified the request. Mr. Donat was present. Mr. Kitchen discussed opposition of neighbors. Mr. Caudill clarified the parking. Mr. Haes discussed access and the fence between the residence and this one. With no other discussion a motion was made by Mr. Haes based upon the decision of record. Seconded by Mr. Faubion. The vote to approve was unanimous.

Concepts:

Hinkle Workshop; a request by Andrew and Camille Hinkle to construct a polle barn for multi-use including construction of fishing lures, boat parking and other uses. The property is located at 226 Barbs Lane. Mr. Hinkle was present. Mr. Starrett presented a location map of the site. Discussion followed regarding deliveries, parking, opposition of neighbors and storage. The location of the structure has been changed since the site plan was turned in. Another driveway will be built accessing the structure. Road and Bridge will be contacted regarding coming off the County Road. There will be no signs. With no other discussion this project will proceed to public hearing next month.

122 Fieldstone Dr. Nightly Rental; a request by Jerry & Kathy Mottinger to operate a nightly rental business on property at the Villas of Fieldstone at Branson Creek. There was no representative present. Mr. Haes made a motion to postpone. Mr. Kitchen seconded. The vote to postpone was unanimous.

Beth's Breakaway's Nightly Rental; a request by Beth A. Hammond to operate a nightly rental business from an existing single family dwelling on property located at 186 Fairlane in Ridgedale. Ms. Lightfoot was present to represent the project. Mr. Starrett presented a location map of the site. Ms. Lightfoot stated that the homeowners association had been contacted. Mr. Caudill stated that there were other nightly rentals in the neighborhood in his opinion. Discussion followed regarding size of structure, parking, and lot size. This request will proceed to public hearing next month.

141 Monte Cristo Dr. Nightly Rental; a request by Thomas and Julie Strickler to operate a nightly rental business from property located at the villas of Fieldstone Branson Creek. Mr. Starrett clarified the request. Mr. Strickler was present. Mr. Caudill pointed out that there is another nightly rental on this street. Mr. Faubion clarified that the next door neighbor does not do nightly rental. Mr. Starrett pointed out the other nightly rentals and proposed nightly rentals on the map. Mr. Strickler has owned the property since 2011 and has rented since then. At this point there isn't a local person overseeing the rental, but there is a local person who cleans and maintains. With no other discussion this project will proceed to public hearing next month.

#### Old and New Business:

Mr. Haes discussed the denial process in making a motion.

#### Adjournment:

With no other business on the agenda for May 15, 2017, the meeting adjourned at 7:15 p.m.

### MINUTES TANEY COUNTY PLANNING COMMISSION PUBLIC HEARING MONDAY, JUNE 12, 2017 6:00 P.M. COUNTY COMMISSION HEARING ROOM TANEY COUNTY COURTHOUSE

#### Call to Order:

Chairman Steve Adams called the meeting to order at 6:00 p.m. A quorum was established with six members present. They were: Steve Adams, Dave Stewart, Doug Faubion, Randy Haes, Howard Kitchen, and Randy Fogle. Staff present; Scott Starrett and Bonita Kissee-Soutee.

Mr. Starrett read a statement outlining the procedures for the meeting and presented the exhibits.

#### **Public Hearings:**

Hinkle Workshop; a request by Andrew and Camille Hinkle to construct a pole barn to assemble fishing lures in, located at 226 Barbs Lane. Mr. Starrett read the staff report and presented pictures and location maps of the site. Mrs. Hinkle was present. Mr. Stewart asked if they live in the existing house. She stated that their son lives there. Rick Pickren whose in-laws own the adjoining property was concerned with fumes, compatibility, traffic, and expansion. Mrs. Hinkle addressed the concerns. The business is only a one man operation. There will be no fumes because the products are shipped out to be painted. There will be no customers, traffic or signage. The lures are made of acrylic. He does approximately 200 a month at this time. Mr. Kitchen discussed water and wastewater. With no other questions this request will proceed to final vote next week.

Beth's Breakaway's Vacation Rental; a request by Beth Hammond to operate a nightly rental business on property located at 186 Fairlane Drive, Ridgedale. Tracy Lightfoot was present with Ms. Hammond. Mr. Starrett read the staff report and presented pictures and a location map of the site. Ms. Hammond is the owner of the property. She stated that there are several trees buffering the property from the adjacent residential property and that she has a very good working relationship with them. Mr. Faubion reported a letter received from 140 Fairlane stating concerns regarding strangers in the neighborhood. Mr. Fogle asked if there were any other nightly rentals in the area, and if the bylaws addressed this. Ms. Lightfoot will email the bylaws to the office, which she stated do not address nightly rentals she reported there are other nightly rentals in the neighborhood. This road also accesses Big Cedar, so

there is tourist traffic passing by this property on a daily basis. With no other discussion this request will proceed to final vote next week.

141 Monte Cristo Drive Nightly Rental; a request by Tom and Julie Strickler to operate a nightly rental business on property located at 141 Monte Cristo Drive. Mr. Starrett read the staff report and presented pictures and location maps of the site. Mr. and Mrs. Strickler were present. Mr. Kitchen asked if he received a letter from the Assessor's office and if he provided a copy to the office. Mr. Strickler stated that he had and that he only rents part time to friends and friends of friends. Steve Lamberson a property owner next door who has lived there 3 years, expressed concerns regarding; noise, vandalism, traffic, overcrowding of the clubhouse, property values, and compatibility. Susan Smith also a property owner opposed the request and gave some statistics of the neighborhood such as number of nightly rentals, number of retirees living there, and floor plans of the villas. She also pointed out areas of the Code book that in her opinion covered nightly rentals. Pictures of some of the nightly rentals were presented. Saundra Strange another property owner in the Villas, presented a handout regarding mailouts from real estate companies and other pictures showing damage to some properties. She read a statement opposing the nightly rental use. Wes Strange who has lived there 10 years spoke in opposition to the request. Mr. Faubion pointed out that the developers not only lied to the property owners but to the County as well regarding allowing nightly rentals. Lisa Aguirre, another property owner in the Villas, also expressed concerns opposing the request and berated the staff regarding enforcement. Steve Lamberson spoke again regarding enforcement and continued berating the staff and Planning Commission. Mr. Strickler addressed some of the concerns and asked for any information concerning his property that had been turned in to the office. Mrs. Strickler stated that their villa had not been rented this year for money because they found out they needed to come thru the process. With no other discussion this project will proceed to final vote next week.

Old and New Business:

No discussion.

#### Adjournment:

With no other business on the agenda for June 12, 2017 the meeting adjourned at 7:40 p.m.

### MINUTES TANEY COUNTY PLANNING COMMISSION REGULAR MEETING MONDAY, JUNE 19, 2017, 6:00 P.M. COUNTY COMMISSION HEARING ROOM TANEY COUNTY COURTHOUSE

#### Call to Order:

Vice-Chairman Dave Stewart called the meeting to order at 6:00 p.m. A quorum was established with eight members present. They were: Dave Stewart, Rick Caudill, Doug Faubion, George Cramer, Randy Fogle, Howard Kitchen, Brad Lawrence, and Randy Haes. Staff present; Scott Starrett and Bonita Kissee-Soutee.

Mr. Starrett read a statement outlining the procedures for the meeting and presented the exhibits.

#### Review and Action:

Minutes, May 2017; a motion was made by Mr. Haes to approve the minutes with a correction on May 9, second paragraph spelling of Mr. Haes name. Seconded by Mr. Lawrence. The vote to approve the minutes with the correction was unanimous.

#### Final Votes:

Hinkle Workshop: a request by Andrew and Camille Hinkle to construct a pole barn to be used to assemble fishing lures located at 226 Barbs Lane. Mr. Starrett clarified the request and reviewed the proposed decision of record. Mr. Cramer clarified there would not be any employees. With no other discussion Mr. Cramer made a motion to approve based upon the decision of record. Seconded by Mr. Kitchen. The vote to approve was unanimous.

Beth's Breakaway's Vacation Rental: a request by Beth Hammond to operate nightly rental business on property located at 186 Fairlane Dr. Mr. Starrett clarified the request and reviewed the proposed decision of record with the addition of #9 regarding a timeframe of issuance of the certificate of compliance. Discussion followed. Mr. Cramer made a motion to include in the decision of record the addition of #9. Seconded by Mr. Lawrence. The vote to approve was unanimous. Mr. Haes made a motion to approve the project. Seconded by Mr. Cramer. The vote to approve was unanimous.

141 Monte Cristo Drive Nightly Rental: a request by Thomas & Julie Strickler to operate a nightly rental business on property located at 141 Monte Cristo Drive. Mr. Starrett clarified the request and reviewed the proposed decision of record with the

addition of item #9. Mr. Fogle clarified the square footage and occupancy, discussion followed regarding how this project was approved in the beginning. Mr. Faubion clarified Branson Creek was approved for nightly rental in the very beginning, and pointed out that the next door neighbor had no objections. With no other discussion a motion was made by Mr. Haes to approve based upon the decision of record with the addition of item #9. Seconded by Mr. Lawrence. The vote to approve was six in favor and two against approval with the chairman voting aye. The motion carried.

#### Concepts:

122 Fieldstone Drive Nightly Rental: a request by Jerry & Kathy Mottinger to operate a nightly rental business on property located at Unit B Villas of Fieldstone at Branson Creek. Mr. Starrett clarified the request and presented maps and pictures of the site. Mr. Mottinger was present to explain the reason for his request. Mr. Fogle asked if he had considered renting the property for long term rental. The Commission informed him that he could do this without a permit. The applicant stated that he had not thought of that. He doesn't know how long he might want to rent it. With no other discussion this project will proceed to public hearing next month.

Dollar General: a request by Bobbie & Barbara Thurman to construct a retail shopping business on property located at 125 Quincy Lane. Mr. Starrett clarified the request and presented location maps and a drawing of the site. A representative of Dollar General was present to explain the plans. A soils evaluation will be done later on. With no other discussion this project will proceed to public hearing next month.

670 Amanda Road Nightly Rental: a request by Talus Properties to operate a nightly rental business on property located at Oak Lake Estates Subdivision. Mr. Starrett clarified the request and presented location maps and pictures of the site. The property owner explained they want to nightly rental until they can relocate to this residence, which they estimate to be about 7 years. Discussion followed regarding management. With no other discussion this project will proceed to public hearing next month.

Harp Duplex: a request by Baldknobber Hill, LLC to construct a duplex on lots 3-4 Block 5 of Warnersville Subdivision. Mr. Starrett presented location maps and pictures of the site. The property owners were present to address questions from the Commission. There is an existing two bedroom house and two other structures on the property that will be left there. The other two structures are rented by the month. This request will be for the construction of the duplex and will also be rented by the month. With no other discussion this request will proceed to public hearing next month.

#### Old and New Business:

Mr. Starrett reported that he would not be able to attend the July 17 meeting. If they wished him to attend they could make a motion to move that meeting to the next week. A motion was made to move the meeting to July 24, by Mr. Caudill. Seconded by

Mr. Cramer. The vote to move the meeting date change was unanimous. Mr. Kitchen, Mr. Faubion, and Mr. Fogle will not be able to attend that meeting.

## Adjournment:

With no other business on the agenda for June 19, 2017, the meeting was adjourned at 6:52 p.m.



TANEY COUNTY PLANNING COMMISSION

P. O. Box 383 • Forsyth, Missouri 65653 Phone: 417 546-7225 / 7226 • Fax: 417 546-6861 website: www.taneycounty.org

17-023

## APPLICATION FOR CONCEPT DIVISION III TANEY COUNTY PLANNING COMMISSION

The Concept Application is for the use of the Planning Staff and Commission to enable us to know the nature of the planned project. The official Division III Application for permit will be filed along with everything needed to complete your file, as listed on the Division III Procedure Checklist. Division III Applications: \$150.00, Special Use Applications: \$150.00.

| NAME OF PROJECT: BENDER RETIREMENT HOME / NIGHTLY RENTAL                       |
|--|
| NAME OF APPLICANT: HAROLD J. AND JOLYNN M. BENDER<br>(Must be owner of record) |
| SIGNATURE: Hardel J. Bender DATE: 5-1-17<br>(Must be owner of record)          |
| MAILING ADDRESS: 2367 5. 118 TH ST. WEST ALLIS WE 53227                        |
| relephone: 217-779-7985 EMAIL: thebenders 70stoglobal.net                      |
| <b>Representative Information</b>  |
| NAME OF REPRESENTATIVE: SELF - REPRESENTED                                     |
| MAILING ADDRESS (rep.):  |
| ELEPHONE NUMBER (rep.):  |
| $\begin{array}{llllllllllllllllllllllllllllllllllll$                           |

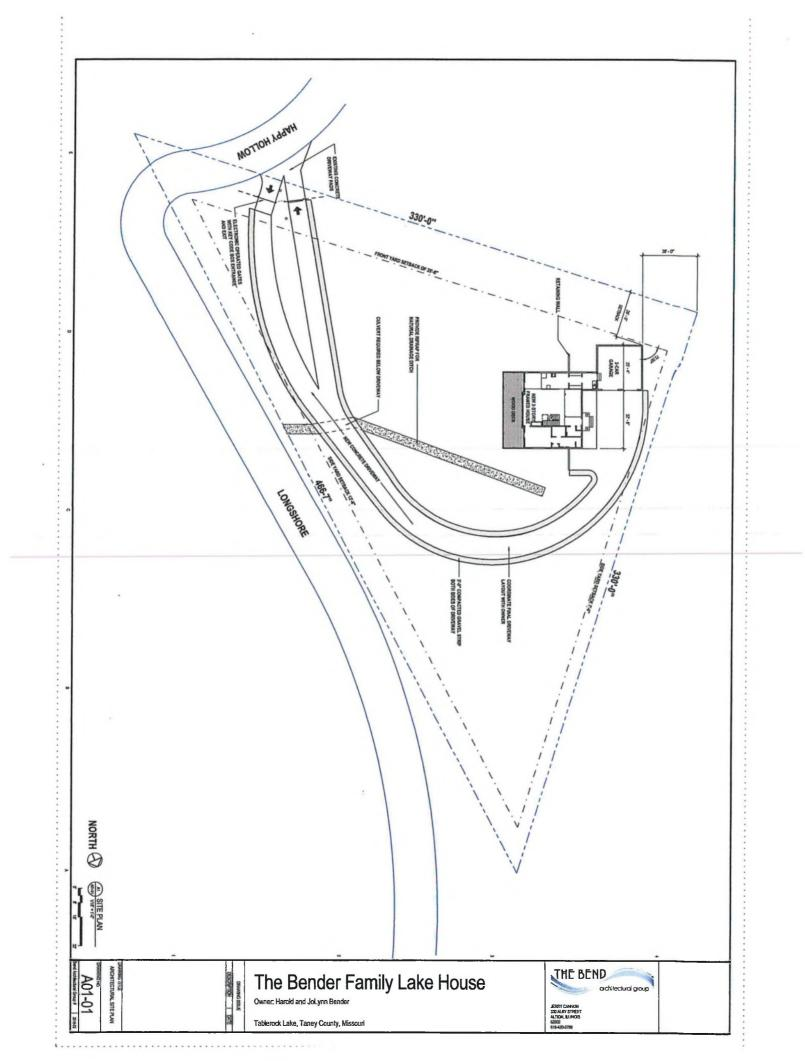
# **Property Information**

| ACCESS TO PROPERTY (street # and name): 515 Happy Hollow Road,   |
|--|
| BLUE EYE MO  |
| Number of Acres (or sq. ft. of lot size): <u>1.25 Acres</u>  |
| PARCEL #: 19-2,0-03-003-001-004.000<br>(Parcel # MUST be on permit. Example: 00-0.0-000-000-000.000. This number is on top left hand corner of<br>property tax statement. If you have not paid taxes on property, must have name of previous owner of property.) |
| SECTION: <u>3</u> TOWNSHIP: <u>2</u> RANGE: <u>22</u>  |
| NAME OF SUBDIVISION (if applicable): WILLIAMS POINT  |
| Lot # (if applicable) <sup>#</sup> 17 BLOCK #  |
| WITHIN 600' FROM THIS PROPERTY IS:<br>(Check all land uses that apply)   |
| <ul> <li>Commercial</li> <li>Multi-Family</li> <li>Residential</li> <li>Agricultural</li> <li>Multi-Use</li> <li>Municipality</li> </ul>   |
| SEWAGE DISPOSAL SYSTEM:  Treatment Plant Central Sewer: District #   |
| WATER SUPPLY SYSTEM:  Community Well  Central: District #  |
| DOES THE PROPERTY LIE IN THE 100-YEAR FLOOD PLAIN?   Yes X No  |
| THIS REOUEST FALLS INTO ONE OR MORE OF THE FOLLOWING<br>CATEGORIES:  |
| Residential       Image: Multi-Family       Commercial       Image: Industrial         Residential       Other - Explain:       Image: Industrial  |

Any proposed project that does not have a posted 911 address must be identified with a survey flag at the proposed access to the property. Failure to post the survey flag will result in a delay of the Public Hearing. Please give a description of your proposed project including all uses: (IMPORTANT: Make this description as complete as possible as your public notice will be based on the information provided here.)

OWNERS OF THE LOT PROPOSE TO BUILD A SIX-BEDROOM FINE - BATHROOM RETIREMENT HOME WITH WELL WATER SEPTIC SYSTEM AND PROPANE GAS, OWNERS ARE SEEKING A SPECIAL USE PERMIT TO RENT HOUSE AS A VACATION RENTAL ON A NIGHTLY OR WEEKLY BASIS, OWNERS WOULD SEEK TO RENT ONLY TO QUALITY RENTERS + VACATIONERS (FAMILIES, Comples BUSINESS GROUPS ETC.). THE GROUP WOULD BE RECLUIRED TO HAVE A RESPONSIBLE DERSON OVER Z 5 YEARS OF AGE. CWNERS HOPE TO BUILD THE HOUSE IN SUMMER - FALL - EARLY WINTER OF ZO18, OWNERS WOULD RETIFE IN THIS HOUSE IN 2016,

Revised 12/19/03






# Bender Retirement Home Nightly Rental

₽E

w٠





TANEY COUNTY PLANNING COMMISSION P. O. Box 383 • Forsyth, Missouri 65653 Phone: 417 546-7225 / 7226 • Fax: 417 546-6861 website: www.taneycounty.org

17-30

## APPLICATION FOR CONCEPT DIVISION III TANEY COUNTY PLANNING COMMISSION

The Concept Application is for the use of the Planning Staff and Commission to enable us to know the nature of the planned project. The official Division III Application for permit will be filed along with everything needed to complete your file, as listed on the Division III Procedure Checklist. Division III Applications: \$150.00, Special Use Applications: \$150.00.

| NAME OF PROJECT: 1345 OAK WOOD DR.  |
|---|
| NAME OF APPLICANT: ROBERT & Meghan Schuck<br>(Must be owner of record)  |
| SIGNATURE: (Must be owner of record) DATE: 7/14/17-   |
| MAILING ADDRESS: 14561 234th ST. TONGANOXIE KS 66036  |
| TELEPHONE NUMBER: 913-208-8817  |
| Representative Information (will be present wy owners)  |
| NAME OF REPRESENTATIVE: Ben Robbins   |
| MAILING ADDRESS (rep.): 1012 Langston Ct. Lawrence KS 66049   |
| TELEPHONE NUMBER (rep.): 913 - 231 - 6177   |
| $\begin{array}{rcl} \text{Concept} = & 8-21-17 \\ \text{P,H} = & 9-11-17 \\ \text{FV} = & 9-18-17 \end{array} \qquad \text{Revised 12/19/03} \end{array}$ |

# **Property Information**

.

| ACCESS TO PROPERTY (street # and name): 1345 DAKWOOD  |
|---|
| Drive Hollester MO  |
| Number of Acres (or sq. ft. of lot size):   |
| PARCEL #: 19-1.0 - 02 - 003 - 001 - 074.000<br>(Parcel # MUST be on permit. Example: 00-0.0-000-000-000.000. This number is on top left hand corner of property tax statement. If you have not paid taxes on property, must have name of previous owner of property.) |
|   |
| SECTION:TOWNSHIP:RANGE:<br>NAME OF SUBDIVISION (if applicable):<br>NAME OF SUBDIVISION (if applicable):<br>OAKWOOD ACKES  |
| Lot # (if applicable) <u>// <!--2</u--> BLOCK #</u>   |
| WITHIN 600' FROM THIS PROPERTY IS:<br>(Check all land uses that apply)  |
| □ Commercial □ Multi-Family   |
| SEWAGE DISPOSAL SYSTEM:  Treatment Plant Central Sewer: District #  |
| WATER SUPPLY SYSTEM: Community Well Central: District #   |
| DOES THE PROPERTY LIE IN THE 100-YEAR FLOOD PLAIN?  Ves INO   |
| THIS REOUEST FALLS INTO ONE OR MORE OF THE FOLLOWING<br>CATEGORIES:   |
| Residential       Image: Multi-Family       Commercial       Image: Industrial         Special Use       Other – Explain:       Image: Commercial       Image: Commercial   |

#### **Marla Pierce**

From: Sent: To: Subject: Robert R Schuck, DC [rschuckdc@gmail.com] Monday, August 07, 2017 1:57 PM Marla Pierce Re: description of proposed project

Marla,

I am sorry, the application was a little redundant and confusing to me after I printed it. I don't know if the the pages were mixed up after printing or if the application served more than one purpose and I didn't think that certain portions applied.

We, the owners of 1345 Oakwood Dr, Hollister MO are seeking permission through the special use permit process to allow nightly renters in our home. We intend to provide information necessary to become compliant with Taney county and the Western Taney county fire in order to be granted legal permission to do so.

Please let me know if this will suffice.

**Robert R Schuck, DC / CEO** *Midwest Chiropractic Center Physical Therapy Solutions Free State Fitness* 

On Aug 7, 2017, at 1:42 PM, Marla Pierce <<u>MarlaP@co.taney.mo.us</u>> wrote:

Hi Rob, I called and left a message on your voice mail, I need a description of your proposed project, please email me with that description and I will print it and add it to the planning commission packet. Please contact me if you have any questions. Thanks, Marla Pierce Taney County Planning 417-546-7225

1

Any proposed project that does not have a posted 911 address must be ideratified with a survey flag at the proposed access to the property. Failure to post trae survey flag will result in a delay of the Public Hearing. Please give a description of your proposed project including all uses: (IMPORTANT: Make this description as complete as possible as your public notice will be based on the information provided here.)

| _ |   |             |   |                  |   |
|---|---|-------------|---|------------------|---|
|   |   | <br>        |   |                  |   |
|   |   |             |   |                  | - |
|   |   |             |   |                  |   |
|   |   |             |   |                  | - |
|   |   | <br>        |   |                  |   |
|   |   |             |   |                  | - |
|   |   | <br>        |   |                  |   |
|   |   |             |   |                  |   |
|   |   | <br>        |   |                  | _ |
|   |   |             |   |                  |   |
|   | • |             |   |                  |   |
|   |   |             | - |                  |   |
|   |   | <br>        |   |                  |   |
|   |   |             |   |                  |   |
|   |   | <br>· ··· - |   |                  |   |
|   |   |             |   |                  |   |
|   |   | <br>        |   |                  |   |
|   |   |             |   |                  |   |
|   |   | <br>        |   |                  |   |
|   |   |             |   |                  |   |
|   |   |             |   |                  |   |
|   |   |             |   |                  |   |
|   |   | <br>        |   |                  |   |
|   |   |             |   |                  |   |
|   |   | <br>        |   |                  |   |
|   |   |             |   |                  |   |
|   |   | <br>        |   |                  |   |
|   |   |             |   |                  |   |
|   |   | <br>        |   |                  |   |
|   |   |             |   |                  |   |
|   |   |             |   | Revised 12/19/03 |   |



TANEY COUNTY PLANNING COMMISSION P. O. Box 383 • Forsyth, Missouri 65653 Phone: 417 546-7225 / 7226 • Fax: 417 546-6861 website: www.tancycounty.org

## DIVISION III PERMIT APPLICATION/AFFIDAVIT TANEY COUNTY PLANNING COMMISSION

| Applicants Name: ROBERT & MEGHAN SCHuckPhone: 913-208-3817      |
|---|
| Project Name (if applicable): 1345 OAKWOOD DR.                  |
| Mailing Address: 1345 OAKWOOD DR. Hollister, MO                 |
| Description of Request: Special Use permit for Nightly Rentals. |
| Required Submittals:  |

Typewritten Legal Description of Property involved in the request Postage for notifying property owners within 600 feet of the request (Later?) Proof of Public Notification in a Newspaper of County-wide Circulation (Later?) Proof of Ownership or approval to proceed with request by the owner Sketch Plan of the project which completely demonstrates request Concept hearing conducted (date) TBD

All plans subject to Planning Commission approval must be submitted with this application; including but not limited to: sketch/site plan, stormwater management plan, sediment and erosion control plan, wastewater disposal plan, revegetation and planting materials plan, and preliminary plats. It is also the applicant's responsibility to supply the Planning Commission with any other information required for completion of the relative and absolute policy checklists as required by the Taney County Development Guidance Code.

In signing this application I understand that if the information given is not true, my application may not be accepted or approved and that my permit may be revoked.


Applicant's Signature

Date of Application



# 1345 Oakwood Dr

w-





## APPLICATION FOR CONCEPT 17-31 DIVISION III TANEY COUNTY PLANNING COMMISSION

The Concept Application is for the use of the Planning Staff and Commission to enable us to know the nature of the planned project. The official Division III Application for permit will be filed along with everything needed to complete your file, as listed on the Division III Procedure Checklist. Division III Applications: \$150.00, Special Use Applications: \$150.00.

| NAME OF PROJECT: Partsly Jane, Nightly Renters                                      |
|---|
| NAME OF APPLICANT: TCS Enterprise, LLC<br>(Must be owner of record)                 |
| SIGNATURE: Conny Blonth DATE: 8.1-1)<br>(Must be owner of record)                   |
| MAILING ADDRESS: 12237 Co Rd &490, Newburg, MO 65550                                |
| TELEPHONE NUMBER: 573-578-1154 573-762-3168   |
| Representative Information  |
| NAME OF REPRESENTATIVE: Tammy R. Smith  |
| MAILING ADDRESS (rep.):   |
| TELEPHONE NUMBER (rep.):  |
|   |
| CONCEPT - Angust 21<br>PH = September 11<br>FY = September 18<br>Revised 01/01/2010 |
| EV = September 10   |

# **Property Information**

| ACCESS TO PROPERTY (street # and name):  |  |
|--|--|
| Partsley Lane  |  |
| Number of Acres (or sq. ft. of lot size): <u>1.88</u>  |  |
| PARCEL #: 09-8.6-27-000-000-015.000<br>(This number is on the top left hand corner of your property tax statement) |  |
| SECTION: 27 TOWNSHIP: 23 RANGE: 20   |  |
| NAME OF SUBDIVISION (if applicable):   |  |
| Lot # (if applicable) BLOCK #  |  |
| WITHIN 600' FROM THIS PROPERTY IS:   |  |
| (Check all land uses that apply)   |  |
| Commercial Multi-Family Residential Agricultural   |  |
| SEWAGE DISPOSAL SYSTEM:  |  |
| Treatment Plant  |  |
| Central Sewer: District #  |  |
| WATER SUPPLY SYSTEM:   |  |
| Community Well   |  |
| Central: District #  |  |
| DOES THE PROPERTY LIE IN THE 100-YEAR FLOOD PLAIN? I Yes X No  |  |
| THIS REQUEST FALLS INTO ONE OR MORE OF THE FOLLOWING   |  |
| CATEGORIES:  |  |
| Residential Dulti-Family Commercial Industrial   |  |
| Revised 12/19/03   |  |
|  |  |

Any proposed project that does not have a posted 911 address must be identified with a survey flag at the proposed access to the property. Failure to post the survey flag will result in a delay of the Public Hearing. Please give a description of your proposed project including all uses: (IMPORTANT: Make this description as complete as possible as your public notice will be based on the information provided here.)

lie would like C miliar R the and C Since Nento ter USL Micht 15 . 92 and would crovide n akh -to th NA Ы Divora 2 for tomi 1es to come and contoms rent padd and Aha these 13 to he ter - ngho tanilies 5 15 also by 0 to à Se for up to 4 Dano an Revised 12/19/03

## DIVISION III PERMIT APPLICATION/AFFIDAVIT TANEY COUNTY PLANNING COMMISSION

| 313 104 3100  |
|---|
| Applicants Name: TCS Enterprise LLC Phone: 573-578-1154     |
| Project Name (if applicable): Sanksley have Nightly Rentals |
| Mailing Address: 12237 Co Rd 8490, Newburg, MO 65550        |
| Description of Request: Nightly Pentals                     |
| Required Submittals:  |

Typewritten Legal Description of Property involved in the request Postage for notifying property owners within 600 feet of the request Proof of Public Notification in a Newspaper of County-wide Circulation Proof of Ownership or approval to proceed with request by the owner Sketch Plan of the project which completely demonstrates request Concept hearing conducted (date)\_\_\_\_\_

All plans subject to Planning Commission approval must be submitted with this application; including but not limited to: sketch/site plan, stormwater management plan, sediment and erosion control plan, wastewater disposal plan, revegetation and planting materials plan, and preliminary plats. It is also the applicant's responsibility to supply the Planning Commission with any other information required for completion of the relative and absolute policy checklists as required by the Taney County Development Guidance Code.


In signing this application I understand that if the information given is not true, my application may not be accepted or approved and that my permit may be revoked.


Applicant's Signature

Date of Application

System ひゃ SEPTIC 51+21 DRIF (bod enm JAN MATIC NEW THERE 5 ----「は」」としろしょう ご SANG WEY Bern - Ste Bart .) 0 しているとれ + PARKSLEY Ð .) 2417 WAY PAEN NG Ty DRIVE WAY + PARKING + 34 FEST WOS -0 8 Elocteic Pred Voug 5 02105 9 T 50 -ifrest in the 

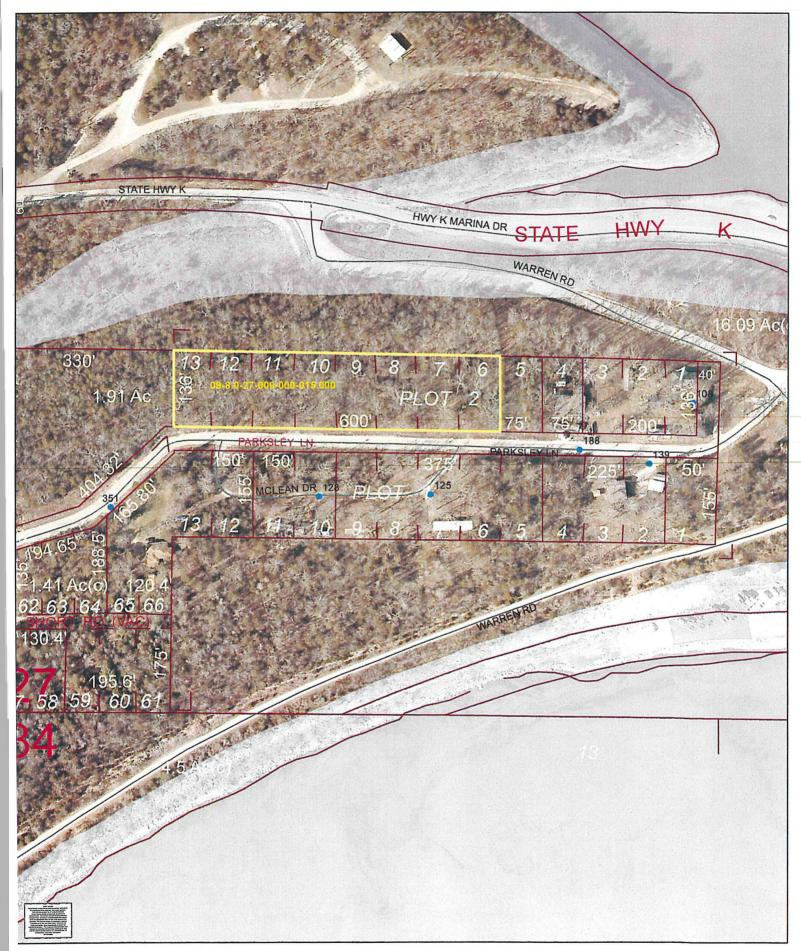
(HIT) 838-5588 (HIT) 838-5588 SIG STATE HIGHWARK KIRBYVILLE, Md. 65679







# Parksley Lane Nightly Rentals





# APPLICATION FOR CONCEPT DIVISION III TANEY COUNTY PLANNING COMMISSION

The Concept Application is for the use of the Planning Staff and Commission to enable us to know the nature of the planned project. The official Division III Application for permit will be filed along with everything needed to complete your file, as listed on the Division III Procedure Checklist. Division III Applications: \$150.00, Special Use Applications: \$150.00.

| hind in a land of the literary                              |
|---|
| NAME OF PROJECT: Nightly Rental Permit Application Renarcon |
| SKANSON, MO   |
| NAME OF APPLICANT: KUTCH RUST                               |
| (Must be owner of record)                                   |
| SIGNATURE: DATE:  |
| (Must be owner of record)                                   |
| MAILING ADDRESS: 8213 NE 12475 St. KC. MO. 64167            |
| TELEPHONE NUMBER: 816-695-2887                              |
| Representative Information                                  |

NAME OF REPRESENTATIVE: Nicolas D. Grimwood

MAILING ADDRESS (rep.): 168 5 Payne Stewart Dr., Bourbon, MO 65616

TELEPHONE NUMBER (rep.): (417) 335- 3550

Concept = 8-21-17-PH = 9-11-17EV = 9-18-17

Revised 01/01/2010

# **Property Information**

| ACC | CESS TO PROPERTY (street # and name): 177 KINGS WAY   |  |  |
|-----|---|--|--|
| PAF | mber of Acres (or sq. ft. of lot size): $70.69 \times 209.09$ (RR<br>ACEL #: $18 - 2.0 - 10 - 002 - 001 - 010.020$<br>(This number is on the top left hand corner of your property tax statement)<br>CTION: $10$ TOWNSHIP: $22$ RANGE: $22$<br>ME OF SUBDIVISION (if applicable): ESTATES AT MAJESTIC POWTE |  |  |
|     | # (if applicable) 4 BLOCK #   |  |  |
|     | WITHIN 600' FROM THIS PROPERTY IS:<br>(Check all land uses that apply)  |  |  |
|     | Commercial Multi-Family Residential Agricultural Multi-Use Information Municipality   |  |  |
|     | SEWAGE DISPOSAL SYSTEM:  Treatment Plant  Central Sewer: District #   |  |  |
|     | WATER SUPPLY SYSTEM:<br>M Community Well  Central: District #   |  |  |
| DO  | ES THE PROPERTY LIE IN THE 100-YEAR FLOOD PLAIN?  PY Yes No   |  |  |
|     | THIS REQUEST FALLS INTO ONE OR MORE OF THE FOLLOWING<br>CATEGORIES:   |  |  |
|     | Residential Difference Multi-Family Commercial Industrial Other – Explain:  |  |  |

Revised 12/19/03

Any proposed project that does not have a posted 911 address must be identified with a survey flag at the proposed access to the property. Failure to post the survey flag will result in a delay of the Public Hearing. Please give a description of your proposed project including all uses: (IMPORTANT: Make this description as complete as possible as your public notice will be based on the information provided here.)

.

| Applicant Seeks a special use perm | it for the                            |
|------------------------------------|---------------------------------------|
| address identified herein.         | al at the                             |
|                                    |                                       |
|                                    |                                       |
|                                    | · · · · · · · · · · · · · · · · · · · |
|                                    |                                       |
|                                    |                                       |
|                                    |                                       |
|                                    |                                       |
|                                    |                                       |
|                                    |                                       |
|                                    | Revised 12/19/03                      |


## Sketch/Site Plan

Division III Special Use Permit Application For Nightly Rental

| Property Address:                  | 177 Kings Way, Branson, MO 65616 |  |
|------------------------------------|----------------------------------|--|
| Number of Bedrooms:                | 6                                |  |
| Maximum Occupancy:                 | 14                               |  |
| <b>Off-Street Parking Spaces</b> : | 7+                               |  |

### **Description of Site/Sketch Plan:**

The Property below has an attached 3-car garage (shown here on the east side) and the driveway (shown here on the north side) can easily accommodate 4 (or more) additional vehicles for off-street parking. Further, the adjoining lots are either undeveloped at this point or are used for residential or other similar purposes (as can be ascertained in the image shown on the following page).



#### DIVISION III PERMIT APPLICATION/AFFIDAVIT TANEY COUNTY PLANNING COMMISSION

| Applicants Name: KUTCH TRUST Phone: B16. 695.2887             |
|---|
| Project Name (if applicable):                                 |
| Mailing Address: 8213 NE 12413 St. KC. MO 64167               |
| Description of Request: Application for Nightly Rental Pernit |
| Required Submittals:  |

Typewritten Legal Description of Property involved in the request Postage for notifying property owners within 600 feet of the request Proof of Public Notification in a Newspaper of County-wide Circulation Proof of Ownership or approval to proceed with request by the owner Sketch Plan of the project which completely demonstrates request Concept hearing conducted (date)\_\_\_\_\_

All plans subject to Planning Commission approval must be submitted with this application; including but not limited to: sketch/site plan, stormwater management plan, sediment and erosion control plan, wastewater disposal plan, revegetation and planting materials plan, and preliminary plats. It is also the applicant's responsibility to supply the Planning Commission with any other information required for completion of the relative and absolute policy checklists as required by the Taney County Development Guidance Code.

In signing this application I understand that if the information given is not true, my application may not be accepted or approved and that my permit may be revoked.

Applicant's Signature

Date of Application



# 177 Kings Way Nightly Rental

-E





TANEY COUNTY PLANNING COMMISSION

P. O. Box 383 • Forsyth, Missouri 65653 Phone: 417 546-7225 / 7226 • Fax: 417 546-6861 website: www.taneycounty.org

### APPLICATION FOR CONCEPT 17-33 DIVISION III TANEY COUNTY PLANNING COMMISSION

The Concept Application is for the use of the Planning Staff and Commission to enable us to know the nature of the planned project. The official Division III Application for permit will be filed along with everything needed to complete your file, as listed on the Division III Procedure Checklist. Division III Applications: \$150.00, Special Use Applications: \$150.00.

| NAME OF PROJECT: LOX VACATION RENTAL   |  |  |  |
|--|--|--|--|
| NAME OF APPLICANT: Jessica and Brian (ox<br>(Must be owner of record)<br>SIGNATURE: (Must be owner of record)<br>(Must be owner of record) |  |  |  |
| MAILING ADDRESS: 1122 Bradley Lane, Bussellville, AR 72801   |  |  |  |
| TELEPHONE: (479) 264-7912 EMAIL: JCOX@, C+1.US   |  |  |  |
| Representative Information<br>NAME OF REPRESENTATIVE: Lessica and Brian Cov.   |  |  |  |
| MAILING ADDRESS (rep.): 1122 Bradley Lane, Russellville, AR 72801  |  |  |  |
| TELEPHONE NUMBER (rep.): (479) 264 - 7912_<br>(479) 967 - 0101   |  |  |  |
| $\begin{array}{llllllllllllllllllllllllllllllllllll$   |  |  |  |

## **Property Information**

| Nur | nber of Acres (or sq. ft. of lot size):   |
|-----|---|
| PAR | <b>CEL #:</b> <u>17 - 8, 0 - 28 -000 - 000 - 001, 117</u><br>(Parcel # MUST be on permit. Example: 00-0.0-000-000-000.000. This number is on top left hand corner of  |
|     | property tax statement. If you have not baid taxes on property, must have name of providus owner of property.)  |
| SEC | TION: 28 TOWNSHIP: 22 RANGE: 21   |
|     | Villas of Fieldstone of Branson Cre<br>ME OF SUBDIVISION (if applicable): Development   |
|     |   |
| Lot | # (if applicable) Unit B Villa BLOCK #  |
|     | WITHIN 600' FROM THIS PROPERTY IS:  |
|     | (Check all land uses that apply)  |
|     |   |
|     | Commercial Multi-Family Residential Agricultural Multi-Use Information Municipality   |
|     |   |
|     | SEWAGE DISPOSAL SYSTEM:   |
|     | Treatment Plant Individual Central Sewer: District #  |
|     |   |
|     |   |
|     | WATER SUPPLY SYSTEM:  |
|     | Community Well  |
|     |   |
| DOI | Community Well  |
|     | Community Well Central: District # Central: District # Central: District # Central: District #  |
|     | Community Well  |
|     | Community Well Central: District # Ce |

Any proposed project that does not have a posted 911 address must be identified with a survey flag at the proposed access to the property. Failure to post the survey flag will result in a delay of the Public Hearing. Please give a description of your proposed project including all uses: (IMPORTANT: Make this description as complete as possible as your public notice will be based on the information provided here.)

| I would like to usequest a special use pe<br>for nightly vintal. It | rmit |
|---|------|
| J ]   | _    |
|   |      |
|   | _    |
|   | _    |
|   | _    |
|   | _    |
|   | _    |
|   | _    |
|   | - ÷. |
| Revised 12/19/03  |      |



TANEY COUNTY PLANNING COMMISSION P. O. Box 383 • Forsyth, Missouri 65653

Phone: 417 546-7225 / 7226 • Fax: 417 546-6861 website: www.taneycounty.org

#### DIVISION III PERMIT APPLICATION/AFFIDAVIT TANEY COUNTY PLANNING COMMISSION

| Applicants Name: Jessica      | Cox      | Phone: (479)2 | 14-7912 |
|-------------------------------|----------|---------------|---------|
| Project Name (if applicable): | Cox Vac  |               |         |
| Mailing Address: 1127 M       |          |               | 12801   |
| Description of Request: SDR   | eial Use | Permit        |         |
| Required Submittals:          |          |               |         |

Typewritten Legal Description of Property involved in the request Postage for notifying property owners within 600 feet of the request Proof of Public Notification in a Newspaper of County-wide Circulation Proof of Ownership or approval to proceed with request by the owner Sketch Plan of the project which completely demonstrates request Concept hearing conducted (date)\_\_\_\_\_

All plans subject to Planning Commission approval must be submitted with this application; including but not limited to: sketch/site plan, stormwater management plan, sediment and erosion control plan, wastewater disposal plan, revegetation and planting materials plan, and preliminary plats. It is also the applicant's responsibility to supply the Planning Commission with any other information required for completion of the relative and absolute policy checklists as required by the Taney County Development Guidance Code.

In signing this application I understand that if the information given is not true, my application may not be accepted or approved and that my permit may be revoked.

Applicant's Signature

8/2/17

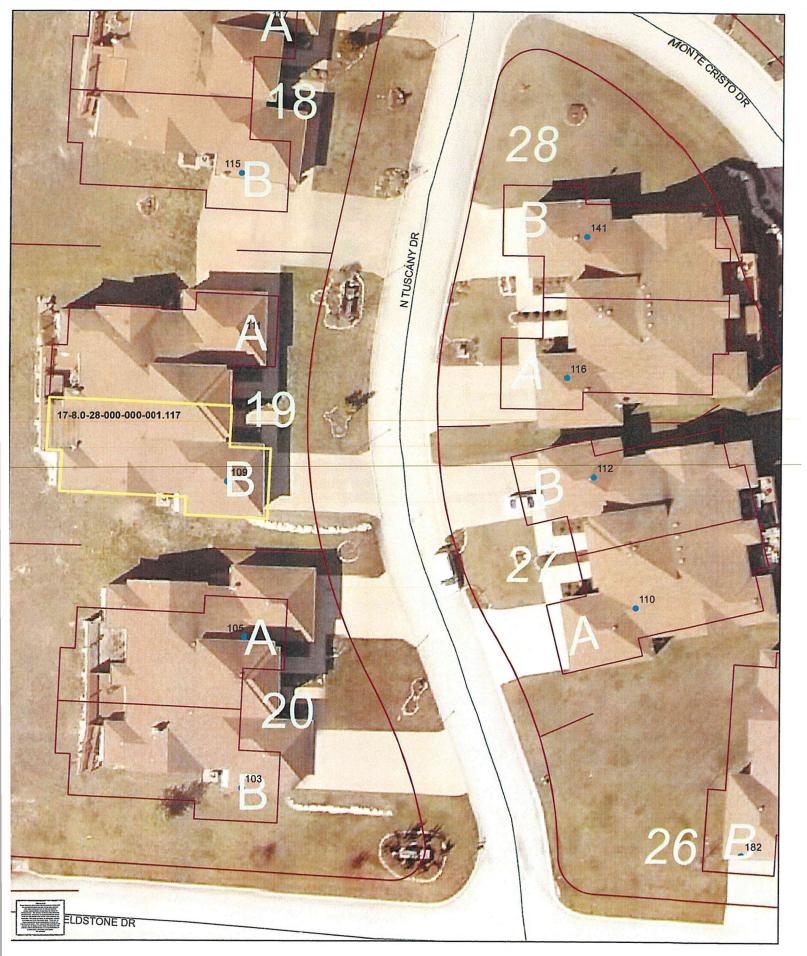
Date of Application



### **Cox Vacation Rental**

N E

w-





TANEY COUNTY PLANNING COMMISSION P. O. Box 383 • Forsyth, Missouri 65653 Phone: 417 546-7225 / 7226 • Fax: 417 546-6861 mebsite: mww.taneycounty.org

17-34

### APPLICATION FOR CONCEPT DIVISION III TANEY COUNTY PLANNING COMMISSION

The Concept Application is for the use of the Planning Staff and Commission to enable us to know the nature of the planned project. The official Division III Application for permit will be filed along with everything needed to complete your file, as listed on the Division III Procedure Checklist. Division III Applications: \$150.00, Special Use Applications: \$150.00.

| NAME OF PROJECT: Jowa Colony   |
|--|
| NAME OF APPLICANT: Larry Staab-Barrington Capital<br>(Must be owner of record) |
| SIGNATURE: Aug Must be owner of record) DATE: 8-2-17                           |
| MAILING ADDRESS: 14736 C.R. 8430, West Plains, MO<br>654715-                   |
| TELEPHONE: 417-257-4450 EMAIL: LarryStaabI Qgmail.com                          |
| Representative Information<br>NAME OF REPRESENTATIVE: <u>Larry</u> Staab       |
| MAILING ADDRESS (rep.): Same as above  |
| TELEPHONE NUMBER (rep.): 417-2544450   |
|  |

### **Property Information**

| ACCESS TO P   | PROPERTY (street # and name): 422 Inva Color  |
|---------------|---|
| Ho            | lister, Mo  |
| Number of A   | cres (or sq. ft. of lot size):  |
| PARCEL #:     | 18 - 6.0 - 13 - 0003 - 004 - 010.000<br>(This number is on the top left hand corner of your property tax statement) |
| SECTION:      | 13 TOWNSHIP: 22 RANGE: 22   |
| NAME OF SU    | BDIVISION (if applicable): <u>Escher</u>  |
| Lot # (if app | licable)BLOCK #   |
|               | WITHIN 600' FROM THIS PROPERTY IS:<br>(Check all land uses that apply)  |
| Commer        | rcial 🛛 Multi-Family 🤅 Residential 🔅 Agricultural   |
|               | SEWAGE DISPOSAL SYSTEM:   |
|               | WATER SUPPLY SYSTEM: Community Well Central: District #   |
| DOES THE PR   | ROPERTY LIE IN THE 100-YEAR FLOOD PLAIN?  Ves  No   |
| THIS REC      | DUEST FALLS INTO ONE OR MORE OF THE FOLLOWING<br>CATEGORIES:  |
| Resider       |   |

Revised 12/19/03

Any proposed project that does not have a posted 911 address must be identified with a survey flag at the proposed access to the property. Failure to post the survey flag will resuft in a delay of the Public Hearing. Please give a description of your proposed project including all uses: (IMPORTANT: Make this description as complete as possible as your public notice will be based on the information provided here.)

We respectfully request the zoning board permit us to change the zoning on 422 lowa Colony to allow for Weekly/Nightly rentals. There will be strict adherence of renting to families or retired individuals. The rental periods should be a week or longer. This home will not be rented to individuals under the age of 30. Our goal is a longer rental period. In Florida, we rented homes to foreigners primarily from Germany and Switzerland; they are terrific clients and problem free repeat visitors who brought money to our local economy. The home is a two bedroom two bath with quality finishes, furnishing and a terrific view of Port Royal Golf Course. This location has ample parking for multiple cars and a boat if desired. Two spots are in the carport, a large parking area next to it, and a large circle drive way. Thus there will not be any cars on the county road way. We feel with the Branson Airport has an un-taped international market. This would be a great fit and would benefit our local economy and exposure to Branson as well. Thank you in advance for the considering this change in zoning.

#### **DIVISION HI PERMIT APPLICATION/AFFIDAVIT** TANEY COUNTY PLANNING COMMISSION

| Applicants Name:    | Larry            | Staab   | Ph  | one: 417- | -257-41 | 150    |
|---------------------|------------------|---------|-----|-----------|---------|--------|
| Project Name (if ap |                  |         |     |           |         |        |
| Mailing Address:    | 14736            | CR 8    | 430 | West      | Plains  | mo     |
| Description of Requ | iest: <u>Spc</u> | cial Us | seL | Deekly    | Rental  | 65775- |
| Required Submittal  | s:               |         |     | 1         |         |        |

Typewritten Legal Description of Property involved in the request Postage for notifying property owners within 600 feet of the request Proof of Public Notification in a Newspaper of County-wide Circulation Proof of Ownership or approval to proceed with request by the owner Sketch Plan of the project which completely demonstrates request Concept hearing conducted (date)

All plans subject to Planning Commission approval must be submitted with this application; including but not limited to: sketch/site plan, stormwater management plan, sediment and erosion control plan, wastewater disposal plan, revegetation and planting materials plan, and preliminary plats. It is also the applicant's responsibility to supply the Planning Commission with any other information required for completion of the relative and absolute policy checklists as required by the Taney County Development Guidance Code.

In signing this application I understand that if the information given is not true, my application may not be accepted or approved and that my permit may be revoked.

pplicant's Signature Birring the Capital LLC Date of Application



## Iowa Colony Vacation Rental

W

