## THERE WILL BE NO AUGUST 11, MEETING DUE TO NO PROJECTS TO BE HEARD UNDER THE PUBLIC HEARING PROCESS.

## WE WILL PROCEED ON TO THE REGULAR MEETING ON AUGUST 18.

## INFORMATION FOR THIS MEETING IS CONTAINED IN THIS PACKET.

THANK YOU. STAFF



TANEY COUNTY PLANNING COMMISSION

P. O. Box 383 • Forsyth, Missouri 65653 Phone: 417 546-7225 / 7226 • Fax: 417 546-6861 website: www.taneycounty.org

#### AGENDA TANEY COUNTY PLANNING COMMISSION REGULAR MEETING MONDAY, AUGUST 18, 2014, 6:00 P.M. COUNTY COMMISSION HEARING ROOM TANEY COUNTY COURTHOUSE

Call to Order:

*Establishment of Quorum Explanation of Meeting Procedures Presentation of Exhibits* 

Review and Action: Minutes, June 9, 16, 2014

Concepts:

*Creation Experience Museum Saints Street Apartments* 

Old and New Business: Tentative

Adjournment.



TANEY COUNTY PLANNING COMMISSION

P. O. Box 383 • Forsyth, Missouri 65653 Phone: 417 546-7225 / 7226 • Fax: 417 546-6861 website: www.taneycounty.org

#### MINUTES TANEY COUNTY PLANNING COMMISSION PUBLIC HEARING JUNE 9, 2014, 6:00 P.M. COUNTY COMMISSION HEARING ROOM TANEY COUNTY COURTHOUSE

Call to Order:

Chairman Steve Adams called the meeting to order at 6:00 p.m. A quorum was established with seven members present. They were: Steve Adams, Randy Haes, Ronnie Melton, Dave Stewart, Mike Scofield, Rick Caudill, and Doug Faubion. Staff Present: Scott Starrett and Bonita Kissee-Soutee.

Mr. Starrett read a statement outlining the procedures for the meeting and presented the exhibits.

Public Hearing:

KS4547 Highway 265 Cell Tower, a request by Marsha Warakomski to allow AT&T to place a 225' self support telecommunications tower and equipment compound on her property located at 5758 St. Hwy. 248. Mr. Starrett read the staff report and presented pictures and a video of the site. The representative stated that they would provide the fall zone letter before the Division II hearing. Also any requirements would gladly be complied with. He stated that in the beginning they wanted to utilize the existing tower, but it would have needed to be reinforced, and there is no guarantee that would work. So they decided it would be safer and more efficient to build a new tower. Mr. Stewart asked staff why the negative score regarding compatibility. Staff stated that because of the close proximity of the residences. After discussion the public hearing was closed. This project will proceed to final vote next week.

#### Old and New Business:

Discussion followed regarding eliminating the third meeting altogether.

#### Adjournment:

With no other business on the agenda for June 9, 2014 the meeting adjourned at 6:16 p.m.



TANEY COUNTY PLANNING COMMISSION

P. O. Box 383 • Forsyth, Missouri 65653 Phone: 417 546-7225 / 7226 • Fax: 417 546-6861 website: www.taneycounty.org

#### MINUTES TANEY COUNTY PLANNING COMMISSION REGULAR MEETING MONDAY, JUNE 16, 2014, 6:00 P.M. COUNTY COMMISSION HEARING ROOM TANEY COUNTY COURTHOUSE

Call to Order:

Chairman Steve Adams called the meeting to order at 6:00 p.m. A quorum was established with five members present. They were: Steve Adams, Randy Haes, Ronnie Melton, Dave Stewart, Mike Scofield. Staff present: Bob Atchley and Bonita Kissee-Soutee.

Mr. Atchley read a statement outlining the procedures for the meeting and presented the exhibits.

#### Review and Action:

Minutes, May 2014, with no additions or corrections a motion was made by Randy Haes to approve the minutes as written. Seconded by Dave Stewart. The vote to approve the minutes was unanimous.

#### Final Vote:

KS4547 Highway 265 Ceil Tower; request by Marsha Warakomski to allow AT&T to place a telecommunications tower on her property located at 5758 St. Hwy. 248. Mr. Atchley read the proposed decision of record. No applicant or representative was present. With no discussion Mr. Stewart made a motion to approve based upon the decision of record. Mr. Haes seconded. The vote to approve was unanimous.

#### Concepts:

No Concepts.

#### Old and New Business:

Mr. Atchley announced since there are no concepts the Planning Commission might want to vote to cancel the public hearing for July. A motion was made by Randy Haes to cancel the public hearing. Seconded by Ronnie Melton. The vote to cancel was unanimous. Mr. Adams clarified that only the public hearing is canceled at this time. The regular meeting will be held unless staff notifies.

Mr. Atchley presented those present with new copies of Roberts Rules of Order.

Discussion followed regarding the vacancies on Cedar Creek and Branson Townships.

#### Adjournment:

With no other business on the agenda for June 16, 2014 the meeting adjourned at 6: 10 p.m.

RX Date/Time 07/25/2014 09:38 5137558553	P.003
03/06/2010 17:39 5137558553 DEAN BROWN	PAGE 03
07/25/2014 08:45 TANEY COUNTY PLANNING (PAX240000)	F.00 0004
	· \
TANEY TANEY COUNTY PLANNING COMMISSION	IK
I MINIT COUNTER PRIVACE COMMISSION	1,x
P. O. Box 383 • Porsyth, Missouri 65653 COUNTY Phone: 417 546-7225 / 7226 • Fax: 417 546-6861	14
Website: WWW.tansycompy.org	1
	C
ADDI TOÅTTON FOR CONCERT	
APPLICATION FOR CONCEPT	
DIVISION III	
TANEY COUNTY PLANNING COMMISSION	
The Complementary is fear the use of the Disputer Staff and Complete	an ta
The Concept Application is for the use of the Planning Staff and Commissi	
enable us to know the nature of the planned project. The official Division	
Application for permit will be filed along with everything needed to comple	te
your file, as listed on the Division III Procedure Checklist, Division III	
Applications: \$150.00, Special Use Applications: \$150.00.	
NAME OF PROJECT: L'reation Examplence Museum	
D & TIPO, FIT.	
NAME OF APPLICANT: Dran Brown, Trustee of Brown Family Trust	
(Must be owner of record)	
SIGNATURE: Lean Froux XDATE: 7-25-14	
(Must be owner of record)	
MAILING ADDRESS: 5865 Cincinnati - Dayton Road Middletown, OH	45044-9520
rela augurant	
TELEPHONE NUMBER: 573-849-5001	
Representative Information	
MANE OF DEDECEMPATYLE. K. Base	
NAME OF REPRESENTATIVE: Reny Brown	
	فر ومعر بدم
MAILING ADDRESS (rep.): 4180 US 65 Walnut Shade, MO 63	7/1
FID TOTO DOIL	
TELEPHONE NUMBER (rep.): 5/3-878-9916	
0 + -8 - 18	
PH-4-8	
Revised \$2/19/03	
FV- 7-12	
	.1

(Date/Time 3/06/2010	17:39	07/25/2014	09:38	51375585				P.002
07/25/2014		5137558553 NEY COUNTY PLAM	INING	עבו	AN BROWN	(FAX,040000)		1GE 02 Vuzivum
÷								
		-						
			Proper	ty Infor	mation			
			-					
		PROPERTY	/_ <u>}</u>	# d		419/2 115 / 1	1.11 151	1 MO ACT
ACCE	:55 10	PROPERTY	(street a	# and na	me): <u>7</u>	100 11 3 63	Walnut Jr	100 001
								_
Num	ber of A	cres (or sq	ft. of lo	t size):	16.96 An	rcs		
		05-9,0-29-			i.			
(i P	Parcel # MUE roperty tax #	IT be on permit. Ex tetement. If you ha	imple: 00-0.0	-00-000-000-0	00.000, This a	umber is on top	left hand corner of	1
		29						
SECI		<u></u> !	_104113	11 LAT 1				
NAM	E OF SI	BDIVISION	l (if ann	licable):	N/A I	Not Platted		
			. (					
Lot #	(if ap	plicable)		BL	ОСК #			
		,					-	
		WITHIN	1 600' FF	ROM THI	S PROPE	RTY IS:		
		(Ch	eck all l	and uses	that ap	ply)		
÷.,								
P	Comme	ercial 🛛 Mu		y & Res			Agricultural	
		🗆 Multi-	Use		🗆 Mun	licipality		
		CE			L SYSTE	М		
						Individual		
					:#			
					. 11			
			WATER	SUPPLY	SYSTEM	e 5		6
			nity Well		Dr P	rivate Well		
							4	
DOE	S THE P	ROPERTY L	IE IN T	HE 100-1	EAR FLC	DOD PLAI	N? 🛛 Yes 🗖 🕯	No
1	HIS RE	OUEST FAL				OF THE FO	DLLOWING	) i'
			<u>Ç</u> /	TEGORI	ES:			
	4							
							] Industria	
	_),∏Sp	ecial Use	8 C	)ther – Ex	plain: <u>M</u>	inistry		
						0		i c
						Revised 12	/19/03	
							÷	

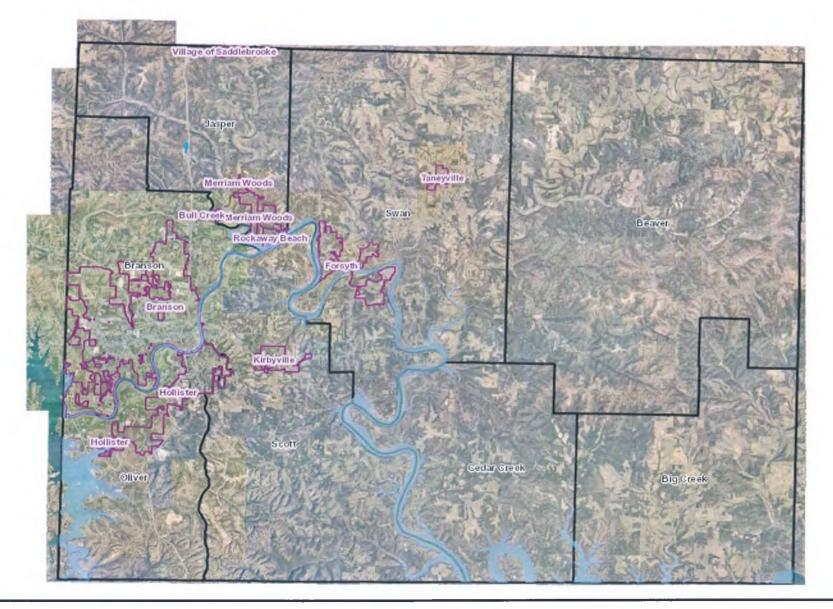
P.004 PAGE 04 P.003/004

Any proposed project that does not have a posted 911 address must be identified with a survey flag at the proposed access to the property. Failure to post the survey flag will result in a delay of the Public Hearing. Please give a description of your proposed project including all uses: (IMPORTANT: Make this description as complete as possible as your public notice will be based on the information provided here.)

.

Christian Gospel Ministry with Free Admission Genesis Based Creation Experience Museum open to public.


Revised 12/19/03



Creation Experience Museum – 4180 U.S. Highway 65 Division III Permit 2014-0005 Taney County GIS - Beacon










Creation Experience Museum – 4180 U.S. Highway 65 Division III Permit 2014-0005 Pictometry – View from the North



Creation Experience Museum – 4180 U.S. Highway 65 Division III Permit 2014-0005 Pictometry – View from the South



Creation Experience Museum – 4180 U.S. Highway 65 Division III Permit 2014-0005 Pictometry – View from the East



Creation Experience Museum – 4180 U.S. Highway 65 Division III Permit 2014-0005 Pictometry – View from the West

# 14-6

### APPLICATION FOR CONCEPT DIVISION III TANEY COUNTY PLANNING COMMISSION

The Concept Application is for the use of the Planning Staff and Commission to enable us to know the nature of the planned project. The official Division III Application for permit will be filed along with everything needed to complete your file, as listed on the Division III Procedure Checklist. Division III Applications: \$150.00, Special Use Applications: \$150.00.

NAME OF PROJECT: Saints Street Apartments
NAME OF APPLICANT: Janey County Board for the Developmentally Disabled (Must be owner of record) (Developmental Connections)
SIGNATURE: May high Executive Director DATE: 7/29/2014 (Must be owner of record)
MAILING ADDRESS: 1533 E. State Hwy 76 Ster Bignson MO65616
TELEPHONE NUMBER: 417-335-4135
<b>Representative Information</b>
NAME OF REPRESENTATIVE: Max Latle
MAILING ADDRESS (rep.): 1533 E. State Hwy 76, Ste. 1, Bignson MO (SCI)
TELEPHONE NUMBER (rep.): 417-335-4135

Revised 01/01/2010

## Property Information

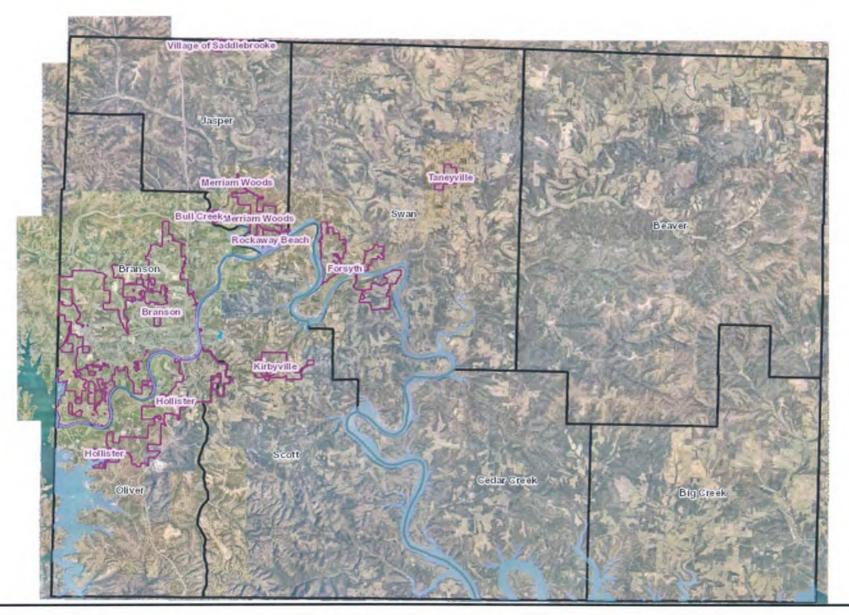
ACCESS TO PROPERTY (street # and name): 178 Saints Street				
Number of Acres (or sq. ft. of lot size):				
PARCEL #: 08-80-34-000-000-007.000 (This number is on the top left hand corner of your property tax statement)				
SECTION: 34 TOWNSHIP: 23 RANGE: 2				
NAME OF SUBDIVISION (if applicable):				
Lot # (if applicable) Lot 3 BLOCK #				
WITHIN 600' FROM THIS PROPERTY IS: (Check all land uses that apply)				
I Multi-Family X Residential X Agricultural I Multi-Use □ Municipality				
SEWAGE DISPOSAL SYSTEM: Treatment Plant Individual Central Sewer: District # Tank, County Regional Sewer District				
WATER SUPPLY SYSTEM:         □ Community Well       □ Private Well         ☑ Central: District #				
DOES THE PROPERTY LIE IN THE 100-YEAR FLOOD PLAIN?  Ves 🕺 No				
THIS REQUEST FALLS INTO ONE OR MORE OF THE FOLLOWING CATEGORIES:				
<ul> <li>□ Residential</li> <li>□ Special Use</li> <li>□ Other - Explain:</li> </ul>				

Revised 12/19/03

Any proposed project that does not have a posted 911 address must be identified with a survey flag at the proposed access to the property. Failure to post the survey flag will result in a delay of the Public Hearing. Please give a description of your proposed project including all uses: (IMPORTANT: Make this description as complete as possible as your public notice will be based on the information provided here.)

allop mont thime ristian ACCASS ho DIDDRI ar XISTING 5 SCCESS 15 855 800

Revised 12/19/03



Developmental Connections Multi-Family Housing – 178 Saints Street Division III Permit 2014-0006 Taney County GIS - Beacon











Developmental Connections Multi-Family Housing – 178 Saints Street Division III Permit 2014-0006 Pictometry – View from the North



Developmental Connections Multi-Family Housing – 178 Saints Street Division III Permit 2014-0006 Pictometry – View from the South



Developmental Connections Multi-Family Housing – 178 Saints Street Division III Permit 2014-0006 Pictometry – View from the East



Developmental Connections Multi-Family Housing – 178 Saints Street Division III Permit 2014-0006 Pictometry – View from the West