

TANEY COUNTY PLANNING COMMISSION

P. O. Box 383 • Forsyth, Missouri 65653 Phone: 417 546-7225 / 7226 • Fax: 417 546-6861 website: www.taneycounty.org

### AGENDA TANEY COUNTY PLANNING COMMISSION REGULAR MEETING MONDAY, APRIL 15, 2013, 6:00 P.M. COUNTY COMMISSION HEARING ROOM TANEY COUNTY COURTHOUSE

### Call to Order:

Establishment of Quorum Explanation of Meeting Procedures Presentation of Exhibits

Review and Action: Minutes, March 2013

<u>Final Votes:</u> Stateline Gun Range His House Bed and Breakfast

### Concepts:

Branson Canyon Apex Practical Firearms Sycamore Creek Family Ranch Kenny Bear Event Center

Old and New Business: Tentative

Adjournment.



TANEY COUNTY PLANNING COMMISSION

P. O. Box 383 • Forsyth, Missouri 65653 Phone: 417 546-7225 / 7226 • Fax: 417 546-6861 website: www.taneycounty.org

### MINUTES TANEY COUNTY PLANNING COMMISSION PUBLIC HEARING MONDAY, MARCH 11, 2013, 6:00 P.M. COUNTY COMMISSION HEARING ROOM TANEY COUNTY COURTHOUSE

Call to Order:

Chairman Rick Treese called the meeting to order at 6:00 p.m. A quorum was established with six members present. They were: Rick Treese, Randy Haes, Ronnie Melton, Steve Adams, Dave Stewart, and Mike Scofield. Staff present: Bob Atchley and Bonita Kissee.

Mr. Atchley read a statement outlining the procedures for the meeting and presented the exhibits.

Public Hearing:

Padgett Landscape Products Supply: a request by John and Mary Padgett to operate a landscape products supply business located at 772 Bee Creek Road. Mr. Atchley read the staff report and presented pictures and a video of the site. Mr. Atchley reported that when the staff report was written it was staff's understanding that the property was utilizing Branson's wastewater system, but upon further investigation it was discovered that it had not been hooked to the central system. Staff contacted the City of Branson regarding the use, and found that they were concerned with the compatibility to the surrounding area. Brian Letterman was present to represent the project. Gary Hertwick representing his father, sister, and brother who live in the neighborhood stated that they are not in favor of a business opening in the neighborhood, because of incompatibility to the surrounding area. Mr. Treese clarified that there would not be an office on the property. A sign will be erected at the bottom of the driveway with a phone number. This business already exists at a different location, this site is for storage for that business. There won't be very many customers coming to the site, only for deliveries, pickup and a few customers, according to Mr. Letterman. Parking was discussed and Mr. Atchley explained how the Code addresses this. Mr. Stewart asked the applicant to clarify what his plans are for the business. Mr. Letterman stated that he felt that since he would be utilizing the property for storage he might as well sell some product from there. Buffering was discussed. Mr. Atchley clarified the buffering requirements, and that the primary concern would be buffering from the private residences. Mr. Stewart discussed security, and that buffering and

screening would address both security and satisfy the Code requirements. Mr. Letterman pointed out the other businesses on Bee Creek Road. Mr. Melton pointed out that only one part of the property would be used. Mr. Letterman stated that there won't be any tractor trailer loads coming in. There will be a maximum of three temporary concrete bunkers for the materials, according to Mr. Letterman. He stated that some of the trees might be removed that are close to the right of way. Mr. Treese asked Mr. Atchley to clarify item #4 of the Decision of Record. Mr. Haes stated that the driveway must meet the 225' site distance for commercial. Mr. Hertwick commented that if there are dump trucks coming in it would disturb the neighborhood. With no more discussion, this project will proceed to final vote next week.

### Old and New Business:

Mr. Atchley reported that he met with the County Commission regarding the nightly rental amendment. Questions posed to the Planning Commission were taxes assessed, and merchants licenses. Mr. Atchley will contact the County Legal Counsel for input at the Planning Commission's request.

Mr. Haes discussed the County Road Standards and how it would affect a six lot subdivision that has a road that does not meet the requirements. The subdivision was approved by the Planning Commission in 2005, but just now asking for plat approval. The standards were adopted in 2009. The County Commission felt that the subdivision should meet the standards. Discussion followed with Mr. Stewart stating that in his opinion the subdivision should not have to meet current standards. Mr. Haes stated that there are several subdivisions that have roads which are incomplete asking for the County to take them over. Mr. Atchley clarified that the subdivision in guestion decision of record did not address adhering to the county road standards. This being because there were none at the time. Mr. Atchley reported that since the rule was done away with that Division III permits were good only for a year, the approval stays in place. Mr. Treese discussed enforcement. Mr. Haes discussed that if a homeowners association goes away, usually the property owners will come to the County Commission for them to maintain the roads. Mr. Melton felt that roads should be built according to the current standards. Discussion followed with the rest of the Planning Commission concurring that it should meet current County Road Standards.

### Adjournment:

With no other business on the agenda for Monday, March 11, 2013 the meeting adjourned at 6:54 p.m.



TANEY COUNTY PLANNING COMMISSION

P. O. Box 383 • Forsyth, Missouri 65653 Phone: 417 546-7225 / 7226 • Fax: 417 546-6861 website: www.taneycounty.org

### MINUTES TANEY COUNTY PLANNING COMMISSION REGULAR MEETING MONDAY, MARCH 18, 2013, 6:00 P.M. COUNTY COMMISSION HEARING ROOM TANEY COUNTY COURTHOUSE

### Call to Order:

Vice-Chairman Steve Adams called the meeting to order at 6:00 p.m. A quorum was established with six members present. They were: Randy Haes, Dave Stewart, Mike Scofield, Ronnie Melton, Steve Adams, and Rick Caudill. Staff present: Bob Atchley and Bonita Kissee.

Mr. Atchley read a statement outlining the procedures for the meeting and presented the exhibits.

### Review and Action:

Minutes: February 2013, with no additions or corrections a motion was made by Rick Caudill to approve the minutes as written. Seconded by Ronnie Melton. The vote to approve the minutes was unanimous.

### Final Vote:

Padgett Landscape Products Supply: request by John and Mary Padgett to operate a landscape products supply business located at 772 Bee Creek Road. Mr. Atchley clarified the request by reading the proposed decision of record and stated that item #4 was removed last week. Mr. Melton asked the applicant to point out where the material will be stored and discussed where the buffering will be. There will be a buffer placed on the north, south and east side extending to the tree line. Mr. Stewart discussed the location of the storage bins. After discussion a motion was made by Rick Caudill to approve based upon the decision of record. Dave Stewart seconded. The vote to approve was unanimous.

### Concepts:

Stateline Gun Range: a request by Terry Filczer to operate an outdoor shooting range for automatic weapons located at 1505 Stateline Road. A 70' carport type structure will be constructed. Mr. Atchley presented a location map of the site. Mr. Filczer presented a topo map of his property. Discussion followed regarding how many acres the project would encompass. Mr. Filczer stated he now has five acres and is going to buy 35 more acres from his sister. Mr. Stewart discussed the slope of the berm. Mr. Haes pointed out that the drawing states the berm will be 15', but Mr. Filczer stated it will be approximately 35'. Mr. Caudill asked for a new drawing showing the elevation and height of the berm. Mr. Haes asked what kind of guns would be used for the target practicing. Mr. Filczer stated it would be hand guns and deer rifles. There will be a charge for using the facility. Hours of operation will be Tuesday through Saturday, 9:00 a.m. to 7:00 p.m. and later in the summer when the days are longer. With no other discussion, this project will proceed to public hearing next month.

His House Bed and Breakfast: a request by Charles LeMoine to operate a bed and breakfast on property owned by Gary and Norma Smalley located at 1482 Lakeshore Dr. Mr. Atchley presented a map of the site. Mr. LeMoine, and Mr. Brawner explained the request. Mr. Brawner gave a brief history of the property and stated that this was previously part of the Doulos Ministries property. Mr. Melton asked how many people will be staying there, and number of parking. Mr. Brawner stated that there is adequate parking which is paved, that was there for the other business. There is central sewer existing. After discussion, this project will proceed to public hearing next month.

Sycamore Family Ranch: this application was withdrawn.

Old and New Business:

Mr. Atchley reported that the County Commission has scheduled another hearing to discuss the pending amendments to the Code. He also reported on the current status of the pending litigation.

Mr. Caudill discussed with Mr. Atchley about how many parking spaces were required per bedroom for nightly rentals.

#### Adjournment:

With no other business on the agenda for Monday, March 18, 2013 the meeting adjourned at 6:40 p.m.



### APPLICATION FOR CONCEPT DIVISION III TANEY COUNTY PLANNING COMMISSION

The Concept Application is for the use of the Planning Staff and Commission to enable us to know the nature of the planned project. The official Division III Application for permit will be filed along with everything needed to complete your file, as listed on the Division III Procedure Checklist. Division III Applications: \$150.00, Special Use Applications: \$150.00.

NAME OF PROJECT: BRANSON CANYON
NAME OF APPLICANT: PHIL Lope 2. (Must be owner of record)
SIGNATURE: Children of record) DATE: 3/5/2013
MAILING ADDRESS: POBOX 3011, OLATHE KS 66063
TELEPHONE NUMBER: 913-269-6565
<b>Representative Information</b>
NAME OF REPRESENTATIVE: PHIL LOPEZ
MAILING ADDRESS (rep.): POBOX 3014 OLWINE KS 66063
TELEPHONE NUMBER (rep.): 913-269-6565

Revised 01/01/2010

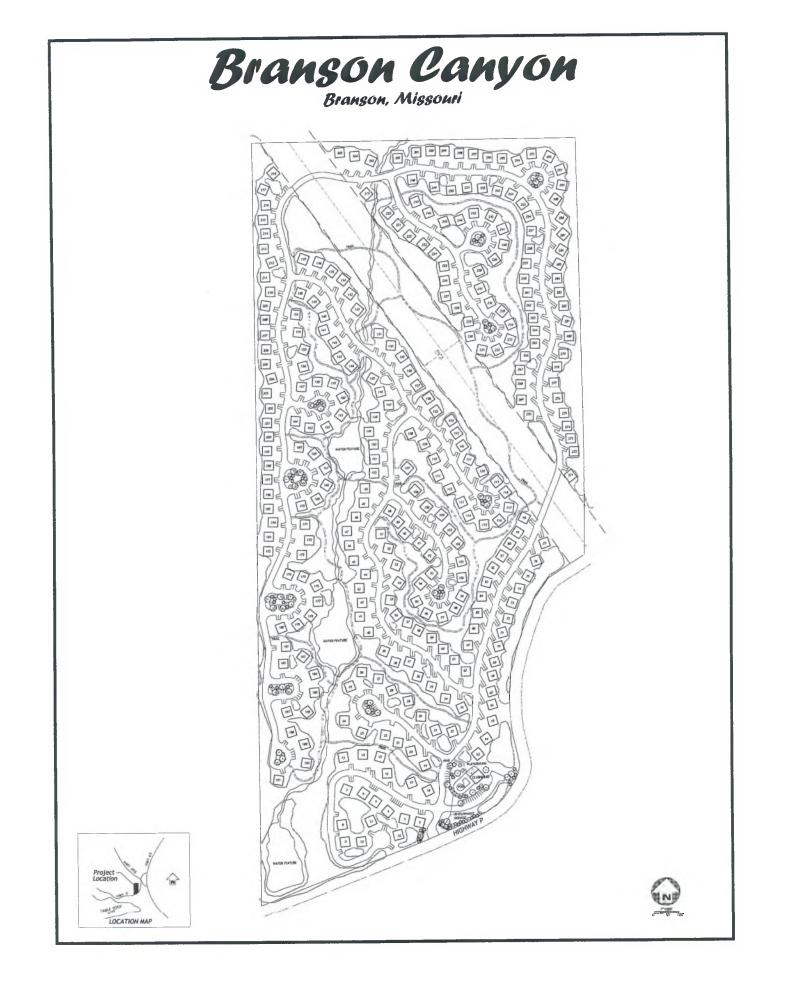
## Property Information

ACCESS TO PROPERTY (street # and name): 140 CANYON Crossing
Hollister Mo. 65672 - off Hury P
Number of Acres (or sq. ft. of lot size): <u>87 Acres</u>
PARCEL #:
SECTION: $1 - 36$ TOWNSHIP: $21 - 27$ RANGE: $27 - 77$
NAME OF SUBDIVISION (if applicable): Branson Canyon
Lot # (if applicable)BLOCK #
WITHIN 600' FROM THIS PROPERTY IS: (Check all land uses that apply)
Commercial I Multi-Family Residential Agricultural Multi-Use I Municipality
SEWAGE DISPOSAL SYSTEM: Treatment Plant Individual Central Sewer: District # Hollister / Cemeraus Point
WATER SUPPLY SYSTEM: □ Community Well □ Private Well □ Central: District # Private Well
DOES THE PROPERTY LIE IN THE 100-YEAR FLOOD PLAIN? - Yes No
THIS REQUEST FALLS INTO ONE OR MORE OF THE FOLLOWING CATEGORIES:
□ Residential □ Special Use □ Special Use □ Commercial □ Industrial □ Other - Explain: <u>Mixeo use Development</u> Primerily Residential
Revised 12/19/03

Any proposed project that does not have a posted 911 address must be identified with a survey flag at the proposed access to the property. Failure to post the survey flag will result in a delay of the Public Hearing. Please give a description of your proposed project including all uses: (IMPORTANT: Make this description as complete as possible as your public notice will be based on the information provided here.)

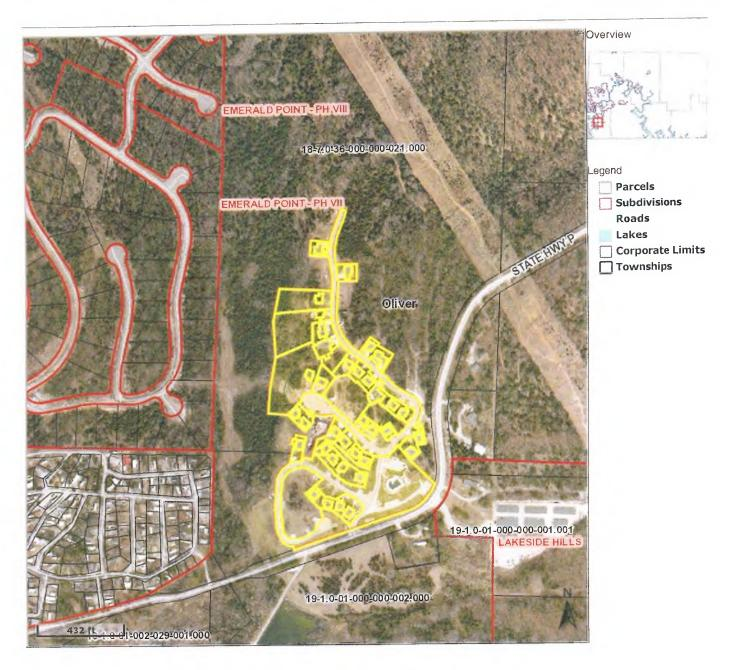
Branson Conyou would like to Request. to Increase and Nightey Routal's from 84-10-281. As a result of increased Markety emons we are Securing more grove formilies looking to muest in Single Frmily homes with the Mighthy Routel Approval.

Revised 12/19/03





Date Created: 3/5/2013



Last Data Upload: 3/5/2013 3:44:21 AM



developed by The Schneider Corporation www.schneidercorp.com



# Branson Canyon





### APPLICATION FOR CONCEPT DIVISION III TANEY COUNTY PLANNING COMMISSION

The Concept Application is for the use of the Planning Staff and Commission to enable us to know the nature of the planned project. The official Division III Application for permit will be filed along with everything needed to complete your file, as listed on the Division III Procedure Checklist. Division III Applications: \$150.00, Special Use Applications: \$150.00.

NAME OF PROJECT: APOX PRACTICAL FAMEARMS
NAME OF APPLICANT: LOWER C. MILLER
SIGNATURE: (Must be owner of record) DATE: 3-25.2013
MAILING ADDRESS: 2750 VICTOR CHURCH RD., BRANSON, MD 65616
TELEPHONE NUMBER: (41) 527-2735
<b>Representative Information</b>
NAME OF REPRESENTATIVE: SINERRY MILLER
MAILING ADDRESS (rep.): SAME
TELEPHONE NUMBER (rep.): (41) 209-5312

Revised 01/01/2010

## **Property Information**

ACCESS TO PROPERTY (street # and name): Z 750 VICTOR CHURCH RA
Number of Acres (or sq. ft. of lot size): 3.03 AURES
PARCEL #:       08-3.0-06-000-000-003.00-2         (This number is on the top left hand corner of your property tax statement)
SECTION: 06 TOWNSHIP: 23 RANGE: 2
NAME OF SUBDIVISION (if applicable):A
Lot # (if applicable) N/A BLOCK # N/A
WITHIN 600' FROM THIS PROPERTY IS: (Check all land uses that apply)
□ Commercial □ Multi-Family ☑ Residential □ Agricultural □ Multi-Use □ Municipality
SEWAGE DISPOSAL SYSTEM:  Treatment Plant Central Sewer: District #
WATER SUPPLY SYSTEM: Community Well Central: District #
DOES THE PROPERTY LIE IN THE 100-YEAR FLOOD PLAIN?  Ves
THIS REOUEST FALLS INTO ONE OR MORE OF THE FOLLOWING CATEGORIES:
<ul> <li>□ Residential</li> <li>□ Special Use</li> <li>□ Other - Explain:</li> </ul>

Revised 12/19/03

Any proposed project that does not have a posted 911 address must be identified with a survey flag at the proposed access to the property. Failure to post the survey flag will result in a delay of the Public Hearing. Please give a description of your proposed project including all uses: (IMPORTANT: Make this description as complete as possible as your public notice will be based on the information provided here.)

I PROPOSE TO STAPT A HOME OCCUPATION / SMALL BUSINESS AT MY PLACE OF RESIDENCE WITH THE PURPOSE TO ASSEMBLE AND SELL FREARMS AND RELATED PRODUCTS. THE RUGINESS WILL BE LONDWITED WITHIN THE LONFINES OF THE EXISTING DWELLING, SO NO ADDITIONAL CONSTRUCTION WILL BE INVOLVED. NO TEST-FRING OF FREAKMS, EITHER BY ME OR BY ANY USTOMER, WILL BE CONDUCTED AT THE PLACE OF BUSINESS. AS I EXPECT LOW SALES VOLUME AT THE BEGINNING, ADDITIONAL VEHICULAR TRAFFIC IMPACT SHOULD BE MINIMAL.

Revised 12/19/03

## Taney County, MO



Date Created: 3/25/2013





developed by The Schneider Corporation Schneider www.schneidercorp.com



# Apex Practical Firearms



#13-8

### APPLICATION FOR CONCEPT DIVISION III TANEY COUNTY PLANNING COMMISSION

The Concept Application is for the use of the Planning Staff and Commission to enable us to know the nature of the planned project. The official Division III Application for permit will be filed along with everything needed to complete your file, as listed on the Division III Procedure Checklist. Division III Applications: \$150.00, Special Use Applications: \$150.00.

NAME OF PROJECT: SYCAMORE CREEK FAMILY RANCH
NAME OF APPLICANT: THOMAS CRAIN
SIGNATURE:
MAILING ADDRESS: 3526 W. FARM ROAD 88 SPRINGFIELD MO 65803
TELEPHONE NUMBER:
<b>Representative Information</b>
NAME OF REPRESENTATIVE: MICHAEL BUTTON
MAILING ADDRESS (rep.): 539 ARIZONA DRIVE; BRANSON, MO
TELEPHONE NUMBER (rep.): 816-914-4963

Revised 01/01/2010

## **Property Information**

ACCESS TO PROPERTY (street # and name): UNDEVELOPED LAND
Number of Acres (or sq. ft. of lot size): $174$ 05-8.0-34- 000-024.000 PARCEL #: $08-2.0-03-000-001-003.000$ (This number is on the top left hand corner of your property tax statement)
SECTION: <u>3</u> TOWNSHIP: <u>23</u> RANGE: <u>2</u>
NAME OF SUBDIVISION (if applicable):
Lot # (if applicable)BLOCK #
WITHIN 600' FROM THIS PROPERTY IS: (Check all land uses that apply)
X Commercial ? □ Multi-Family
SEWAGE DISPOSAL SYSTEM:  Treatment Plant Central Sewer: District #
WATER SUPPLY SYSTEM: Community Well Central: District #
DOES THE PROPERTY LIE IN THE 100-YEAR FLOOD PLAIN? X Yes 🗆 No
THIS REQUEST FALLS INTO ONE OR MORE OF THE FOLLOWING CATEGORIES:
□ Residential □ Multi-Family □ Commercial □ Industrial □ Special Use

Revised 12/19/03

The Family Ranch will strive to provide resources, encouragement, love, and support to families who live in (or travel to) the Branson area. We will be intentional about specifically ministering to blended families, single parent families, and families of special needs children – in addition to traditional families. This will be accomplished through a facility, loving staff, and simple opportunities that help families re-engage, bond, communicate, grow, and have fun together in a Christian environment. Our mission is to "create memories and build families that last."

The focal point will be a large, nicely finished barn that will potentially include a large gathering room, prayer room, conference rooms, small movie theater for family friendly movies, food/clothing pantry, general store, a coffee shop, and a loft area where local musicians would perform in an intimate setting. We will possibly conduct a church service in the gathering room on Saturday evenings before our barn dance.

#### Our **<u>big</u>** vision would potentially include the following:

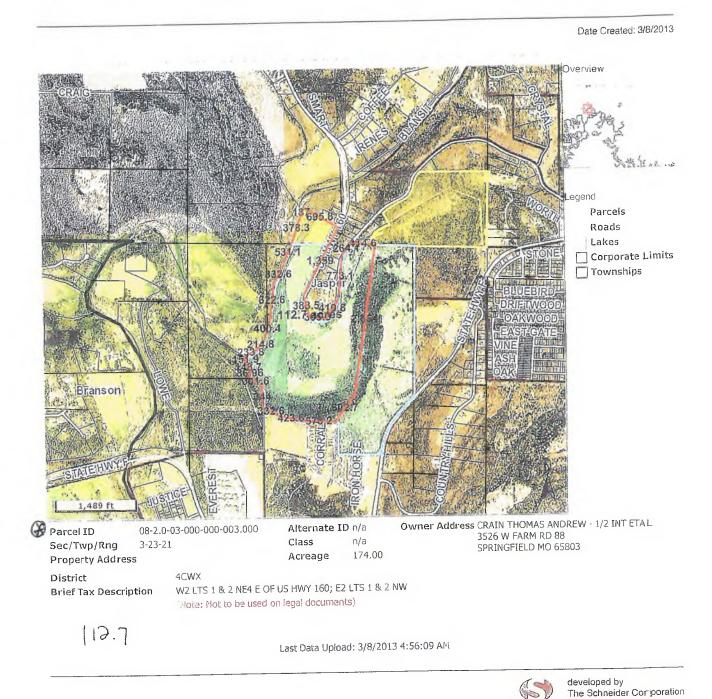
Movies on the outside of the barn in warmer weather Old-fashioned games and outdoor activities for families Tree houses Hayrides Fire pits Weddings Small apple orchard, blueberries, tomatoes Pumpkin patch Corn maze Christmas tree lot Fishing Kayaking Picnic areas Amphitheater Camping Lodging in Yurts and/or Conestoga wagons Retreats/conferences/concerts Pony rides/horseback riding Hiking/devotional trails School field trips Farmer's market Petting zoo Chicken coup Peddle karts Restaurant Chapel Zipline Water spray zones Concessions

This concept is a combination of agritourism and ministry. This property may also contain a small number of residences for key personnel.

### Taney County, MO



Schneider www.schneidercorp.com





# Sycamore Creek Family Ranch





TANEY COUNTY PLANNING COMMISSION -P. O. Box 383 • Forsyth, Missouri 65653

2

Phone: 417 546-7225 / 7226 • Fax: 417 546-6861 website: www.taneycounty.org

### APPLICATION FOR CONCEPT DIVISION III TANEY COUNTY PLANNING COMMISSION

The Concept Application is for the use of the Planning Staff and Commission to enable us to know the nature of the planned project. The official Division III Application for permit will be filed along with everything needed to complete your file, as listed on the Division III Procedure Checklist. Division III Applications: \$150.00, Special Use Applications: \$150.00.

NAME OF PROJECT: Kenny Bear Event Center	
NAME OF APPLICANT: Kenneth Lavere Patz (Must be owner of record)	
SIGNATURE: DATE:	
MAILING ADDRESS: PO Box 156 Rockaway Beach Mo 65740	
TELEPHONE NUMBER: CUN 337-0430	
<b>Representative Information</b>	
NAME OF REPRESENTATIVE: Dean Paul	
KMAILING ADDRESS (rep.): PO BOX 156 Rockmay Beach MD6570	10
TELEPHONE NUMBER (rep.): CHID 332-7776	

it dame , Orpand, muc Leve R

Revised 12/19/03

.1

## **Property Information**

ACCESS TO PROPERTY (street # and name): 3971 State Highway 176
Rockaway Beach MO 65740
Number of Acres (or sq. ft. of lot size):
PARCEL # 08-1.0.1-001-032-04.001 (Parcel # MUST be on permit. Example: 00-0.0-000-000-000.000. This number is on top left hand corner of property tax statement. If you have not paid taxes on property, must have name of previous owner of property.)
SECTION:TOWNSHIP:RANGE:
NAME OF SUBDIVISION (if applicable):
Lot # (if applicable) (1, the is BLOCK # 1)A
WITHIN 600' FROM THIS PROPERTY IS: (Check all land uses that apply)
Commercial 🗆 Multi-Family 🗆 Residential 🔅 Agricultural 🛱 Multi-Use 🔅 Multi-Use
SEWAGE DISPOSAL SYSTEM:  Treatment Plant Central Sewer: District #
WATER SUPPLY SYSTEM: Community Well Central: District #
DOES THE PROPERTY LIE IN THE 100-YEAR FLOOD PLAIN?   Yes X No
THIS REQUEST FALLS INTO ONE OR MORE OF THE FOLLOWING CATEGORIES:
□ Residential □ Multi-Family ⊠ Commercial □ Industrial ⊠ Special Use □ Other – Explain:
Revised 12/19/03

Any proposed project that does not have a posted 911 address must be identified with a survey flag at the proposed access to the property. Failure to post the survey flag will result in a delay of the Public Hearing. Please give a description of your proposed project including all uses: (IMPORTANT: Make this description as complete as possible as your public notice will be based on the information provided here.)

Kenny Bear Frient Center
On site camping Tout and RV
Horse Barn Saloon - 40x32 existing
Rallys
cancerts
Special Grants Rental
9 Jane Shooting Rango.
Mature Trail
Revised 12/19/03



# Kenny Bear Event Center

⊳E

